

Chemostratigraphy of the Jurassic System: applications, limitations and implications for palaeoceanography

HUGH C. JENKYN¹, CHARLES E. JONES², DARREN R. GRÖCKE³, STEPHEN P. HESSELBO¹ & D. NEIL PARKINSON⁴

¹*Department of Earth Sciences, University of Oxford, Parks Road, Oxford OX1 3PR, UK
(e-mail: hugh.jenkyns@earth.ox.ac.uk)*

²*Department of Geology and Planetary Sciences, 321 Engineering Hall, University of Pittsburgh, Pittsburgh, PA 15260, USA*

³*Department of Geology, Royal Holloway, University of London, Egham Hill, Egham TW20 0EX, UK*

⁴*Parkinson Geoscience Ltd, 39 Sydney Road, Richmond TW9 1UB, UK*

Abstract: Current chemostratigraphical studies of the Jurassic System primarily involve the use of one sedimentary component (marine organic carbon), one divalent transition metal substituted in carbonate (manganese), and two isotopic tracers: strontium-isotope ratios ($^{87}\text{Sr}/^{86}\text{Sr}$) and carbon-isotope ratios ($\delta^{13}\text{C}_{\text{carb}}$ and $\delta^{13}\text{C}_{\text{org}}$) in carbonate and in organic matter. Other parameters such as Mg/Ca and Sr/Ca ratios in calcite, oxygen-isotope ratios ($\delta^{18}\text{O}$) in carbonate, sulphur-isotope ratios ($\delta^{34}\text{S}$) in carbonate-hosted sulphate, nitrogen-isotope ratios ($\delta^{15}\text{N}_{\text{org}}$) in organic matter, osmium-isotope ratios ($^{187}\text{Os}/^{188}\text{Os}$) in black shales and neodymium-isotope ratios ($^{143}\text{Nd}/^{144}\text{Nd}$) in various mineral phases are also useful but at present give poor resolution because the database is incomplete or compromised by various factors. Stratigraphical patterns in total organic carbon (TOC) can be of either local or regional significance, depending on the lateral extent of the former nutrient-rich and productive water mass. Divalent manganese follows a similar pattern, being concentrated, most probably as a very early diagenetic phase, only in oxygen-depleted waters that typically underlie zones of elevated organic productivity. Shifts in Mg/Ca and Sr/Ca ratios on the time scale of ammonite subzones seem largely to reflect temperature changes. Strontium-isotope ratios from pristine skeletal calcite provide a global signal; $\delta^{13}\text{C}$ values from carbonates with minimal diagenetic overprint potentially do the same, although small spatial differences in palaeo-water-mass composition may have been locally significant. Oxygen-isotope determinations on carbonate rocks and fossils generally yield values that are too scattered to be stratigraphically useful, because they reflect palaeotemperature, the evaporation–precipitation balance in sea water and the impact of any diagenesis involving an aqueous phase. Nitrogen-isotope ratios in organic matter reflect the chemistry of ancient water masses as affected by nitrate utilization and denitrification, and the stratigraphical pattern of this parameter is more likely to correlate only on a regional basis. Neodymium-isotope ratios in sea water are also water mass dependent and greatly affected by regional sources and oceanic current systems. Preliminary data on sulphur-isotope ratios in carbonates and osmium-isotope ratios in organic-rich shales, both potentially offering global correlation, indicate that these tracers may be valuable, although the records at present are not sufficiently well established to allow high-resolution regional correlation. In all cases, biostratigraphically well-dated reference sections, against which the relevant geochemical data have been calibrated, are required in the first instance. To date, studies on the stratigraphical distribution of organic carbon have been principally carried out in both northern (Boreal) and southern (Tethyan) Europe; carbon-isotope stratigraphy has been undertaken primarily, but not exclusively, on bulk pelagic sediments from the Alpine–Mediterranean or Tethyan domain; and strontium-isotope stratigraphy has been undertaken largely on calcitic skeletal material (belemnites and oysters) from northern and southern Europe. In many sections, including those containing ammonites, multi-parameter chemostratigraphy can give resolution that exceeds that attainable by classic biostratigraphical means. Strontium-isotope ratios in skeletal calcite are a particularly powerful tool for illustrating changes in sedimentary rate and revealing gaps in the stratigraphical record.

Keywords: Jurassic, chemostratigraphy, palaeoceanography, strontium isotopes, carbon isotopes, oxygen isotopes, black shales.

A number of geochemical parameters showing stratigraphical variation through the Jurassic have been successfully employed as an aid to correlation and as an index of changing palaeoceanographical conditions. These parameters include the following: total organic carbon (TOC) values of clay-rich sediments; magnesium, manganese and strontium contents of carbonate phases; carbon-isotope ratios of carbonates and organic carbon; oxygen-isotope ratios of skeletal calcites; nitrogen-isotope ratios of organic carbon; sulphur-isotope ratios of carbonate phases;

strontium-isotope ratios of skeletal calcites; osmium-isotope ratios in organic-rich mudrocks. The degree of stratigraphical resolution attained varies widely between these different chemical parameters, depending both on intrinsic limitations (degree of isotopic homogeneity of the ocean, residence time of the chemical species in question, rates of chemical change through time, effects of diagenesis) and the quality of current databases. The following account draws on data obtained primarily from British and other European Jurassic sections, where the most

Organic carbon

Triassic–Jurassic boundary

Sediments close to the Triassic–Jurassic boundary in northern Europe are locally relatively enriched in organic carbon and their facies associations suggest deposition in oxygen-depleted conditions (Hallam 1987, 1995). In one section from Somerset, England, organic-carbon (TOC) values rise to around 10 wt% in the more shaly lithologies (Cohen & Coe 2002). In Canada, TOC values rise to 4–5 wt% from a background of 1–3 wt% in Triassic–Jurassic boundary sections from Queen Charlotte Islands, British Columbia (Ward *et al.* 2001). However, stratigraphical definition across the system boundary is too problematic at present to say whether or not relative enrichment in organic carbon is confined to any particular interval.

Sinemurian interval

Within the *semicostatum* Zone of the British Sinemurian sequence, a shaly unit, locally dark coloured and organic-carbon-rich, is developed in the *scipionianum* Subzone. In Dorset, this interval is represented by the lower part of the Shales-with-Beef (*sensu* Hallam 1960); in Somerset it occurs within the Doniford Shales; in Yorkshire it is developed within the Calcareous Shales; and in the Hebrides within the Pabay Shale (e.g. Palmer 1972; Page 1992; Hesselbo & Jenkyns 1995; Hesselbo *et al.* 1998).

Fig. 1. Ammonite-based zonal and subzonal scheme, based on Boreal faunas, adopted in this account. The subzonal numbering scheme broadly follows Jones *et al.* (1994b, c). Zones with no formal subzonal divisions have been divided into two intervals. Data from Cope *et al.* (1980a, b) with modifications from Page (1995) and Callomon & Cope (1995). It should be noted that a number of non-Boreal zones, mentioned in the text, are not listed here. The differences in Toarcian ammonite zonation across Europe are discussed in the text and illustrated in Fig. 5. With regard to the Oxfordian interval, the Tethyan *transversarium* Zone probably corresponds to the upper part of the *tenuiserratum* Zone and the *glosense* Zone; the *glosense* Zone should equate with the *alternoides* Zone of the Russian Platform; the Tethyan *bifurcates* Zone probably corresponds to the *serratum* and *regulare* Zones; the Tethyan *bimammatum* Zone largely corresponds to the *rosenkrantzi* Zone (Atrops *et al.* 1993; Matyja & Wierbowski 1994).

JURASSIC	BAJOCIAN	parkinsoni	bomfordi	87	TITHONIAN		oppressus	177
			truellei	86				176
			acris	85				175
		garantiana	tetragona	84			anguliformis	174
			dichotoma	83				173
			subfurcatum	82			kerberus	
		baculata	81			171		
		polygyralis	80	okusensis				170
		banksi	79				169	
		blagdeni	78			glaucolithus		168
		humphriesianum	77				167	
		romani	76	albani				166
		sauzei				75		165
						74	fitoni	
			laeviuscula	73				163
		laeviuscula	trigonalis	72				rotunda
			sayni	71				161
				70			pallasioides	
		ovalis		69				159
			68	pectinatus	paravirgatus	158		
	discites				67	castlecottensis	157	
		formosum	66		hudlestoni	encombensis	156	
		concaum	65	reisiformis		155		
	bradfordensis	gigantea	64	wheatleyensis		wheatleyensis	154	
		bradfordensis	63		smedmorensis	153		
		murchisonae	62		scitulus		152	
	murchisonae	obtusiformis	61			151		
		haugi	60	elegans			150	
		scissum			59		149	
			58		autissiodorensis		148	
	opalinum			57			147	
			56	eudoxus			146	
		aalensis			55		145	
	moorei		54		mutabilis		144	
	levesquei		53			143		
	levesquei	dispansum	52	cymodoce			142	
		fullaciosum	51			141		
		striatulum	50		baylei		140	
	variabilis		49			139		
			48	rosenkrantzi		bauhini	138	
		bifrons	crassum		47	marstonense	137	
	fibulatum		46		regulare		136	
	commune			45			135	
		falciferum	44	serratum		serratum	134	
		falciferum	exaratum		43	koldeweyense	133	
	semicelatum		42		glosense	glosense	132	
	tenuicostatum		tenuicostatum	41		tlouaiskii	131	
		clevelandicum	40	tenuiserratum		blakei	130	
		paltum			39	tenuiserratum	129	
	hawskerense		38		densiplicatum	maltonense	128	
apvrenum	gibbosum		37	cordatum		127		
	subnodosus	36	costicardia	126				
	stokesi	figulinum	35	bukowskii	125			
davoei		34	praecordatum	124				
davoei		capricornus	33	scarburgense	123			
	maculatum	32	lamberti	lamberti	122			
	luridum	31		henrici	121			
ibex	valdani	30		spinosum	120			
	massenianum	29	proniae	119				
	jamesoni	jamesoni	28	phacinum	118			
brevispina		27	grossouveti	117				
polymorphus		26	obductum	116				
PLIENSCHACHIAN	jamesoni	taylori	25	coronatum		115		
		aplanatum	24		jason	114		
		macdonnelli	23		medea	113		
	rariocostatum	macdonnelli	22	calloviense	enodatum	112		
		rariocostatoidea	21		calloviense	111		
		densinodulum	20		galliaeii	110		
	oxynotum	oxynotum	19	koenigi	curtilobus	109		
		simpsoni	18		gowerianus	108		
		denotatus	17		kamptus	107		
	obtusum	stellare	16	herveyi	terebratus	106		
		obtusum	15		keppleri	105		
turneri		14	discus		104			
SINEMURIAN	turneri	brooki	13	discus	hollandi	103		
		resupinatum	12			102		
		scipionianum	11		orbis	101		
	semicostatum	lyra	10	hodsni	quercinus	100		
		bucklandi	9		fortecostatum	99		
		rotiforme	8		bullatinimorphus	98		
	HETTANGIAN	angulata	conybegari	7	morrisi		97	
			depressus	6			96	
			complanata	5		subcontractus	95	
		liasicus	extranodosa	4	progracilis		94	
			laqueus	3			93	
portlocki			2			92		
planorbis		johnstoni	1	tenuiplicatus		91		
	planorbis	0			90			
Triassic/Jurassic boundary interval					89	zigzag	macrescens	88
					87		convergens	86

There are no published detailed organic-carbon profiles for these units known to us, but the facies change from underlying lighter-coloured, typically coarser-grained clastic sediments into darker shales is striking in all British exposures (Hesselbo & Jenkyns 1998). An organic-rich shaly horizon of this age can be traced into continental Europe (e.g. Urlichs 1977) and possibly into North and South America (Hallam 1981, 1987); the stratigraphy suggests regional transgression and deepening. In Dorset, black shales with relatively high TOC values extend through the *turneri* Zone into the *obtusum* Zone. The chemostratigraphy of the facies developed during Sinemurian time, their regional correlation and palaeoceanographic significance, require further investigation.

Toarcian interval

The lower Toarcian sequence provides the best-developed and best-documented example of an anomalously carbon-rich shale of regional extent. This is the unit variously known as the Jet Rock in Yorkshire, England, the Posidonienschiefer in northern Germany and Switzerland, and the Schistes Carton(s) in France. Pioneering studies of the stratigraphical variation in TOC and carbon isotopes of carbonate and organic matter in these formations were undertaken by Küspert (1982, 1983). Hollander *et al.* (1991) provided similar data from a core through the Schistes Carton(s) in the Paris Basin, but without the benefit of high-resolution biostratigraphy. Sælen *et al.* (1996) presented TOC data in a stratigraphical context from the Grey Shales and Jet Rock of Yorkshire. Jenkyns & Clayton (1997) and Jenkyns *et al.* (2001) gave detailed TOC profiles through the Jet Rock at Hawsker Bottoms (near Robin Hood's Bay, Yorkshire) and its stratigraphical equivalents in cores from the Mochras (Gwynedd) and Winterborne Kingston (Dorset) Boreholes. The data (Figs. 2 and 3) show clearly that levels of maximum enrichment in organic carbon characterize the lower to middle *exaratum* Subzone of the *falciferum* Zone, with highest values in the middle *exaratum* Subzone in Hawsker Bottoms (10–15 wt% TOC) and Mochras (2–2.5 wt% TOC). Zonation is poor over this interval in the Winterborne Kingston Borehole because no ammonites that characterize the *tenuicostatum* Zone or *exaratum* Subzone have been found (Ivimey-Cook 1982) and the TOC 'spike' can only be tentatively assigned to the lower *falciferum* Zone. Detailed chemostratigraphical profiles through the Posidonienschiefer of SW Germany show the same stratigraphical pattern of enrichment in organic carbon (Schmid-Röhl *et al.* 1999; Röhl *et al.* 2001) although the zonal scheme is slightly different (maximum TOC, typically 10–15 wt%, in the *elegantulum*, *exaratum* and lowest portion of *elegans* Subzones, the lower limits of which are based on the first appearances of the index species, together corresponding to the lower to middle *exaratum* Subzone in England (Howarth 1992)).

Organic-rich shales are also represented within the Abnormal Fish Bed (*exaratum* Subzone) of Northamptonshire and Oxfordshire, and as the Portree Shales (possibly top of *tenuicostatum* Zone; middle and upper *exaratum* Subzone) in the Hebrides (Howarth in Cope *et al.* 1980a; Howarth 1992). They are also developed offshore in the southern North Sea (Riegraf *et al.* 1984; Fleet *et al.* 1987) and the North Celtic Sea (Murphy *et al.* 1995). They are absent on the Dorset coast, where only the upper part of the *exaratum* Subzone is proved (Howarth 1992) and much of the Toarcian sequence is condensed into the pink-coloured calcareous–ferruginous Junction Bed (Howarth in Cope *et al.* 1980a; Jenkyns & Senior 1991).

The lower Toarcian organic-carbon-rich shales are unique in the Jurassic sequence because their distribution is effectively

global (Fig. 4). Additional examples are known from central and southern Europe (where the black shales are commonly intimately associated with manganese carbonates), north Africa, the Middle East, Siberia, Madagascar, offshore Australia, North and South America and Japan (Guex 1973; Jenkyns 1988; Baudin *et al.* 1990; Jenkyns *et al.* 1991; Leith *et al.* 1992; Nikitenko & Shurygin 1992; Jenkyns *et al.* 2001). Their deposition has been attributed to the impact of an Oceanic Anoxic Event, a phenomenon causing excess carbon burial, probably triggered by an increase in productivity of organic-walled and siliceous plankton, across a range of marine environments that consequently became poorly oxygenated (Jenkyns 1999). In North America, Japan and Madagascar the likely age of the organic-rich facies is *tenuicostatum*–*falciferum* Zone (Jenkyns 1988). In one locality in Japan, Toarcian carbon-rich shales, attributed to the Oceanic Anoxic Event, occur within an allochthonous sequence of radiolarian cherts, derived from the former Pacific Ocean (Hori 1997). This important occurrence shows that organic-rich sediments were deposited in the deep oceans as well as on continental margins and shelf seas, and underscores the global significance of this event.

In the Southern Alps of Italy, the carbon-rich black shales (TOC values typically 1–5 wt%, Jenkyns *et al.* 2001) are locally interbedded with manganoan carbonates; the sequences are attributed to the *falciferum* Zone and possibly the *tenuicostatum* Zone (Jenkyns *et al.* 1985). However, elsewhere in Italy it has been argued that these characteristic facies could be somewhat older. For example, in the Marche–Umbria region of Italy, the black carbon-rich shales are attributed to the interval between the middle *tenuicostatum* Zone and lower *serpentinus* Zone, most probably lying entirely within the *tenuicostatum* Zone (Bucefalo Palliani & Mattioli 1994; Monaco *et al.* 1994; Nini *et al.* 1996; Parisi *et al.* 1996). These age assignments are based, at least in part, on ammonite faunas. If we take the TOC maximum as a time-constant horizon, a partial equivalence between the *exaratum* Subzone of the English Boreal province and the *tenuicostatum* Zone, as identified in Marche–Umbria, is thus implied (Bucefalo Palliani & Mattioli 1994; Jenkyns & Clayton 1997).

According to Nini *et al.* (1996) and Parisi *et al.* (1996), the base of the *serpentinus* Zone in the Italian Apennines is defined by the first occurrence of *Hildaites*. In the English sections studied by Howarth (1992), however, this form appears midway through the *exaratum* Subzone, effectively coincident with the upper stratigraphical limit of the TOC maximum (Jenkyns & Clayton 1997). It seems therefore that, if the first occurrence of *Hildaites* provides a reliable marker across northern and southern Europe, the palaeontological data and chemostratigraphical data are in perfect agreement (Fig. 5).

In the Subbetic sections of southern Spain, the black shales, whose few TOC values are c. 1 wt%, are ascribed to the upper part of the *polymorphum* Zone (assumed to largely correlate with the *tenuicostatum* Zone) and the lower part of the *serpentinus* Zone (Jiménez *et al.* 1996). Again, using the same argument, there may be some equivalence in time between the upper part of the *polymorphum* Zone in the Subbetic of Spain and the *exaratum* Subzone of the British Boreal province. Some Italian workers also use the *polymorphum* Zone rather than the *tenuicostatum* Zone, the base of which is similarly defined by the appearance of the first *Dactylioceras*; and the *levisoni* Zone rather than the *serpentinus* Zone, again similarly defined by the first appearance of *Hildaites* (Parisi *et al.* 1998). This zonation, applied to the Marche–Umbrian Apennines and parts of western Greece (Ionian Zone), places the organic-rich black shales in the middle to upper part of the *polymorphum* Zone (Pettinelli *et al.*

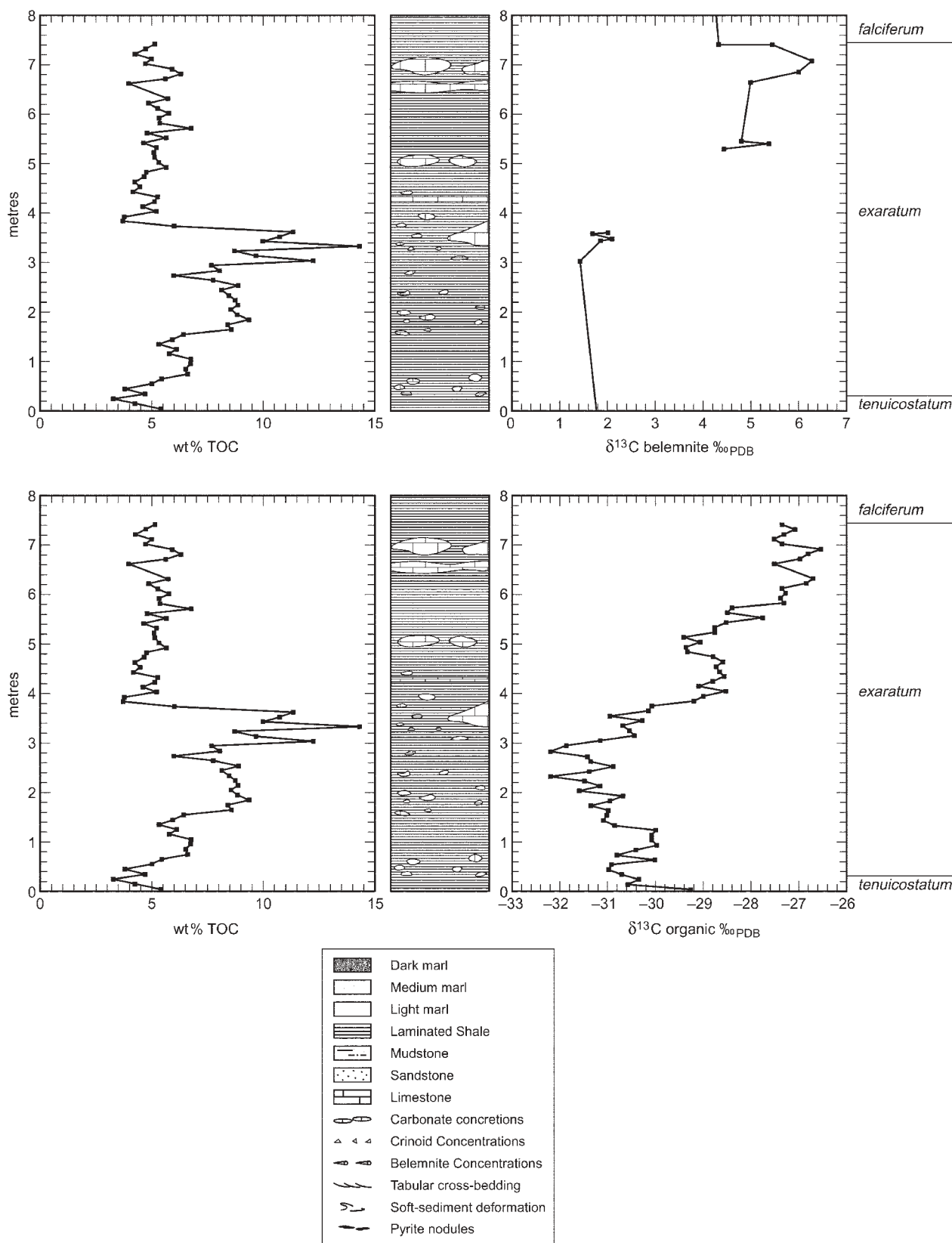


Fig. 2. Bio- and chemostratigraphy ($\delta^{13}\text{C}_{\text{belemnites}}$ and $\delta^{13}\text{C}_{\text{org}}$ v. total organic carbon (TOC)) for lower Toarcian sequence (Jet Rock), Hawsker Bottoms, near Robin Hood's Bay, Yorkshire, England. It should be noted how the highest values of organic carbon and lowest values of $\delta^{13}\text{C}_{\text{org}}$ characterize the lower half of the *exaratum* Subzone, as defined in Britain. Relative maxima in $\delta^{13}\text{C}_{\text{belemnites}}$ and $\delta^{13}\text{C}_{\text{org}}$ are characteristic of the upper *exaratum* Subzone. Data from Howarth (1962, 1992), Jenkyns & Clayton (1997) and Jenkyns *et al.* (2001). Belemnite data are from Sælen *et al.* (1998) and come from several localities along the Yorkshire coast. Key to lithological symbols in this figure and for Figs. 3, 6, 8, 9, 12 and 13 also shown.

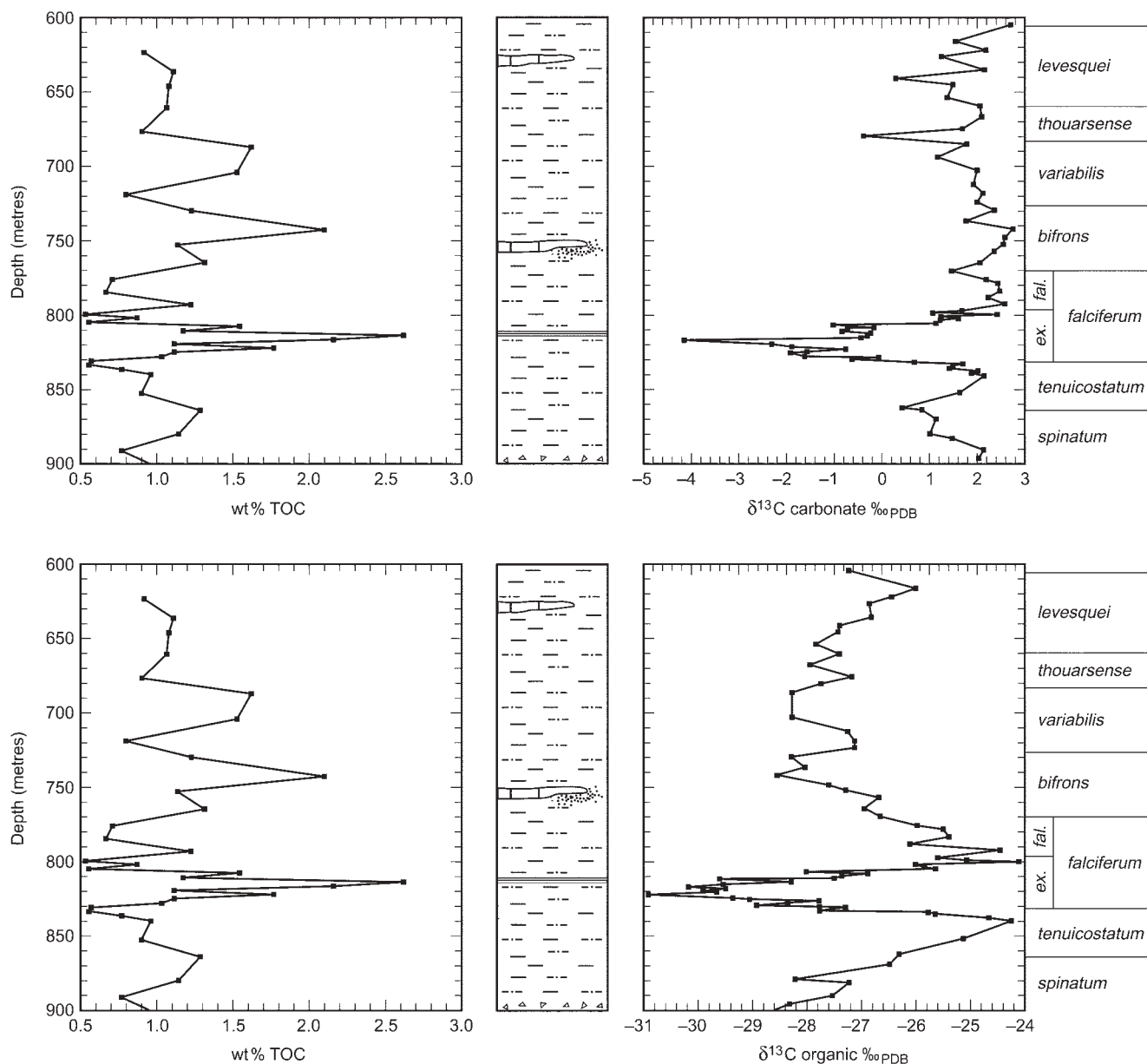


Fig. 3. Bio- and chemostratigraphy ($\delta^{13}\text{C}_{\text{carbonate}}$ and $\delta^{13}\text{C}_{\text{org}}$ v. TOC) for the lower Toarcian sequence, Mochras Borehole, Gwynedd, Wales. It should be noted how the highest values of organic carbon characterize the lower half of the *exaratum* Subzone, as is the case in Yorkshire, although the absolute values are much lower. Relative minima in $\delta^{13}\text{C}_{\text{carbonate}}$ and $\delta^{13}\text{C}_{\text{org}}$ also characterize this interval. It should be noted particularly how the negative $\delta^{13}\text{C}_{\text{org}}$ excursion interrupts a broader positive excursion. These relationships, and those illustrated in Fig. 2, are interpreted as the response to major changes in global carbon cycling, particularly burial of excess planktonic organic matter and release of gas hydrates (Jenkyns 1988, 1999; Hesselbo *et al.* 2000a). Data from Ivimey-Cook (1971), O'Sullivan *et al.* (1971), Jenkyns & Clayton (1997) and Jenkyns *et al.* (2001). Lithological symbols as in Fig. 2.

1995). In one Greek section on Lefkas Island, analytical data show highest TOC values (*c.* 0.6–0.7 wt%) in the upper part of the black-shale section attributed to the higher part of the *polymorphum* Zone. TOC values in lower Toarcian sections elsewhere in Greece are similarly low, typically not exceeding 2 wt% (Baudin & Lachkar 1990). Again, this pattern is consistent with a coeval TOC maximum across northern and southern (Tethyan) Europe (Fig. 5). In Hungary, the organic-rich shales (TOC typically 0.5–4.5 wt%) and associated ore-grade manganoan carbonates are referred to the *tenuicostatum* and early *falciferum* Zones (Jenkyns *et al.* 1991; Dulai *et al.* 1992; Vetö *et al.* 1997).

To summarize: the TOC maxima in the British and German sections and the principal level of black carbon-rich shales in the Alpine–Mediterranean domain can be everywhere assigned to the lower to middle *exaratum* Subzone in terms of the Boreal (British) ammonite zonation (Fig. 5) or its equivalents. Even though organic-carbon values are much higher in northern than Tethyan Europe (Jenkyns 1985), the implication is that, across the whole of this region, the productivity and burial of planktonic organic matter was most pronounced during this interval of early Toarcian time. Increases in productivity imply increases in nutrient availability in the photic zone, probably linked to major changes in climate, in turn probably forced by excess volcano-

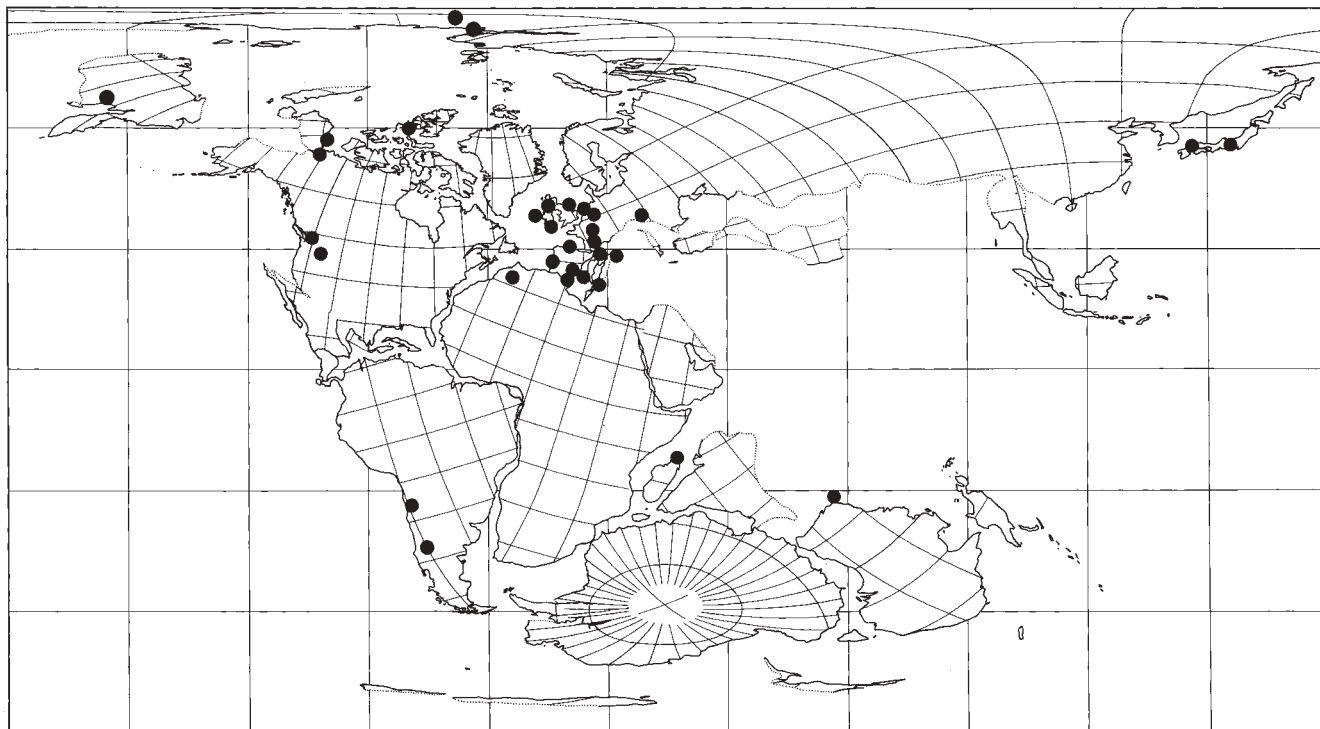


Fig. 4. Global distribution of Toarcian black shales. In the majority of cases, the carbon-rich sediments are dated as *tenuicostatum/polymorphum* to *falciferum/serpentinus/levisoni* Zones according to the zonal scheme adopted. Modified from Jenkyns (1988) with additions from Guex (1973), Baudin *et al.* (1990), Soussi *et al.* (1990), Dulai *et al.* (1992), Howarth (1992), Nikitenko & Shurygin (1992), Bucefalo Palliani & Mattioli (1994), Murphy *et al.* (1995), Jiménez *et al.* (1996), Parisi *et al.* (1996), Hori (1997) and Vetö *et al.* (1997). This remarkable global distribution of carbon-rich sediment is attributed to the impact of an Oceanic Anoxic Event fostered by increased production and burial of planktonic organic matter (Jenkyns 1988, 1999).

Potential cosmopolitan index genus	Italy/Spain biostratigraphy (Marche–Umbria, Subbetic)	British biostratigraphy (Yorkshire)	Chemostratigraphical indices, local and regional
F.O. <i>Hildoceras</i>	<i>serpentinus/levisoni</i> Zone	<i>falciferum</i> Subzone	
		hiatus	Jump in values of $^{87}\text{Sr}/^{86}\text{Sr}$: Yorkshire
		<i>exaratum</i> Subzone	$\delta^{13}\text{C}$ maximum: Northern and Southern Europe
F.O. <i>Hildaites</i>	<i>tenuicostatum/polymorphum</i> Zone	hiatuses or extreme condensation	steep climb in $^{87}\text{Sr}/^{86}\text{Sr}$ values: Yorkshire
		<i>exaratum</i> Subzone	TOC maximum, $\delta^{13}\text{C}$ minimum: Northern and Southern Europe
F.O. <i>Dactylioceras</i>		<i>tenuicostatum</i> Zone	

Fig. 5. Comparison between biostratigraphical schemes in Britain (Yorkshire) compared with Italy and Spain. It should be noted that the end of the *tenuicostatum* Zone is clearly diachronous. The first occurrence of *Hildaites*, which defines the base of the *serpentinus* Zone in the Tethyan region, appears midway through the *exaratum* Subzone in Britain, hence the black shales with the highest TOC fall into the *tenuicostatum* Zone in Italy and Spain and lower part of the *exaratum* Subzone of the *falciferum* Zone in Britain. Data from Howarth (1992), Jiménez *et al.* (1996), Nini *et al.* (1996) and Jenkyns & Clayton (1997). Local strontium-isotope events for the Yorkshire section, indicating the presence of condensed sections and hiatuses, are also indicated.

genic carbon dioxide (Jenkyns 1999; Pálffy & Smith 2000; Jones & Jenkyns 2001). Regional deepening during the *falciferum* Zone is established for many areas of the globe (Hallam 1981; Jenkyns 1988; Hesselbo & Jenkyns 1998).

Callovian interval

In Britain, the Oxford Clay, of mid-Callovian to early Oxfordian age, crops out between Dorset and Yorkshire. It is organic-rich in

its lower levels (*jason*, *coronatum* and *athleta* Zones) where exposed in the English Midlands (Morris 1980; Hudson & Martil 1991). Organic-carbon values rise above the mid-Callovian background (c. 4 wt% TOC) in both the lower *jason* Subzone and the mid-*phaeinum* Subzone, where values locally attain 15 wt% (Kenig *et al.* 1994). Hudson & Martil (1991) favoured relatively high productivity of marine phytoplankton as the major source of organic matter. The Dunans Shale of the Isle of Skye, with TOC values in the 4–10 wt% range, is also of *jason* and *coronatum*

Zone age; the overlying Dunans Clay, pertaining to the *athleta* and *lamberti* Zones, has few TOC values exceeding 2 wt% (Cope *et al.* 1980b; Fisher & Hudson 1987). There are no high-resolution studies of the regional extent of these carbon-rich levels, largely because of paucity of exposure, and they may well be local to the British Isles. Callovian facies are not organic rich in the North Sea, Paris Basin and the western Subalpine region of France (e.g. Espitalié *et al.* 1987; Dromart *et al.* 1989). In the Vocontian Trough of SE France the so-called 'Terres Noires' comprise a >1 km section of black shales of Bathonian–Callovian–Oxfordian age whose TOC values, in its upper portion, range between 0.5 and 1.5 wt% (Tribovillard 1988; de Graciansky *et al.* 1998), but high-resolution chemostratigraphy is not established. Poorly dated Callovian black shales are known from the Middle East (Bein & Binstock 1985; Stoneley 1987; Carrigan *et al.* 1995) and the western central Atlantic (Robertson & Ogg 1986).

Oxfordian interval

The only known organic-rich deposit in the Oxfordian of the British area is the Flodigarry Shale on the Isle of Skye, whose basal portion is dated as pertaining to the *tenuiserratum* and *glosense* Zones. This organic-rich interval apparently has some lateral continuity outside the British Isles, although the zonal schemes are difficult to cross-correlate because of the provincial nature of Oxfordian ammonites (Jenkyns 1996). In the central Russian Platform, for example, the *tenuiserratum* Zone and the proposed equivalent to the *glosense* Zone (the *alternoides* Zone) are represented by deep-marine organic-rich clays (Sahagian *et al.* 1996). In the Himalayan region, the Spiti Shale and its correlatives, which crop out over a distance >1500 km, are black and carbon rich, and locally dated as *transversarium* Zone. This Tethyan ammonite zone is correlated in part with the *tenuiserratum* and *glosense* Zones (Atrops *et al.* 1993; Matyja & Wierbowski 1994). Other Oxfordian black shales are documented from SE France (Terres Noires), North Sea, Greenland, Alaska, Svalbard, western Siberia, western Atlantic, Gulf of Mexico and the Middle East, but dating is generally poor (Tribovillard 1988; Leith *et al.* 1992; Carrigan *et al.* 1995; Fowler & McAlpine 1995). The sedimentary evidence from these and other localities suggests regional deepening and transgression during the *tenuiserratum*–*glosense*–*transversarium* Zones (Jenkyns 1996).

Kimmeridgian–Tithonian interval

Across the British area, five organic-rich bands have been previously recognized as traceable within the black organic-rich shale succession of the Kimmeridge Clay (Gallois 1978; Herbin & Geyssant 1993; Herbin *et al.* 1995). Examples occur in the middle of the *eudoxus* Zone, the upper part of the *eudoxus* and lower part of *autissiodorensis* Zones, the *elegans* Zone, the upper part of the *wheatleyensis* and the lower part of the *hudlestoni* Zones, and the upper part of the *hudlestoni* and lower part of the *pectinatus* Zones. These horizons can be traced from Dorset to Yorkshire and into the North Sea area: they are characteristic of NW Europe (Herbin *et al.* 1993). A high-resolution (composite sample, every 20 cm) organic-carbon stratigraphy for the type Kimmeridge Clay of Dorset is illustrated in Fig. 6: as well as the horizons alluded to above, relatively high TOC values are also registered in black shales from the *scitulus* Zone. Throughout the succession there are subsidiary peaks in TOC, clearly seen in the *mutabilis*, lower *eudoxus* and *pallasioides* Zones where background values are relatively low. Some of these TOC maxima

represent parts of metre-scale sedimentary cycles but others are indicative of more stratigraphically extensive departures from background values (Morgans-Bell *et al.* 2001). From the base of the section up to the *wheatleyensis*–*hudlestoni* Zones there is an increase in the amplitude of the broader TOC peaks or bands and a decline stratigraphically above. Against this background, up to eight or nine (according to whether the two stratigraphically highest peaks are grouped together or not) organic-rich bands may be recognized (Fig. 6).

In the Boulonnais region of France, where the succession contains intercalations of shallow-water sands, only the lower part of *autissiodorensis* Zone and the *elegans* Zone are characterized by carbon-rich clays (Herbin *et al.* 1995).

In Dorset, a horizon known as the Blackstone Band (Fig. 6) occurs exactly at the top of the *wheatleyensis* Zone and its upper boundary hence defines the base of the *hudlestoni* Zone (Cope 1967, 1974). This unit is extraordinarily rich in organic carbon (>50 wt% TOC in some parts, Huc *et al.* 1992; Herbin *et al.* 1995) and readily recognizable in the field and in downhole logs (Cox & Gallois 1981; Herbin *et al.* 1993). As well as being well displayed in its type locality in Dorset, this horizon can also be recognized in boreholes in the region of the Wash, eastern England (Gallois & Cox 1974) and in boreholes in the Vale of Pickering, Yorkshire, and in the North Sea (Herbin *et al.* 1993). There has been considerable debate as to whether the richness in organic matter of the Kimmeridge Clay relates primarily to enhanced productivity or enhanced preservation, with most workers favouring productivity of planktonic organic matter as the first-order control (e.g. Huc *et al.* 1992; Ramanampisoa & Disnar 1994; Tribovillard *et al.* 1994; Sælen *et al.* 2000). In this context the formation of the Blackstone must imply the former presence of extremely nutrient-rich and fertile surface waters in parts of northern Europe in latest *wheatleyensis* Zone time. The time of deposition of this unit corresponds to an extremely rapid rise in palaeotemperature and aridity, as determined by palynological data from the southern North Sea (Abbink *et al.* 2001), and a relative increase in silt-grade quartz (Williams *et al.* 2001) in the type locality of the Kimmeridge Clay; these associations are difficult to place in any coherent palaeoceanographic model.

Tracing Kimmeridgian–Tithonian and other organic-rich lithologies, at the highest levels of biostratigraphical resolution, outside the confines of the British and adjacent areas has not proven successful. In the Volga Basin, for example, Kimmeridgian–Volgian organic-rich facies are of different ages (*cymodoce* and upper *rotunda* Zones, Hantzpergue *et al.* 1998). This suggests that individual basins had their own palaeoceanography. In general, Kimmeridgian–Tithonian organic-rich facies are relatively widespread in a global context, being known from South America, western North America, Antarctica, parts of the Atlantic Ocean, Svalbard, East Greenland, Barents Sea, western Siberia and the Middle East (Farquharson 1983; Dypvik 1985; Stein *et al.* 1986; Hallam 1987; Stoneley 1987; Surlyk 1987; Leith *et al.* 1992; Fowler & McAlpine 1995). In Svalbard, organic-carbon values of Upper Jurassic laminated black shales (Janusfjellet Formation) reach almost 12 wt% at some levels (Hvoslef *et al.* 1985). In all, cases, however, stratigraphical resolution is poor. In southern (Tethyan) Europe, Kimmeridgian–Tithonian facies are not generally enriched in organic matter (apart from a possible poorly dated exception described by Danelian & Baudin 1990) and red radiolarian cherts are commonly developed (de Wever & Baudin 1996; Bombardiere & Gorin 2000). Unlike the Toarcian sequence, there is no evidence for a widespread Kimmeridgian Oceanic Anoxic Event.

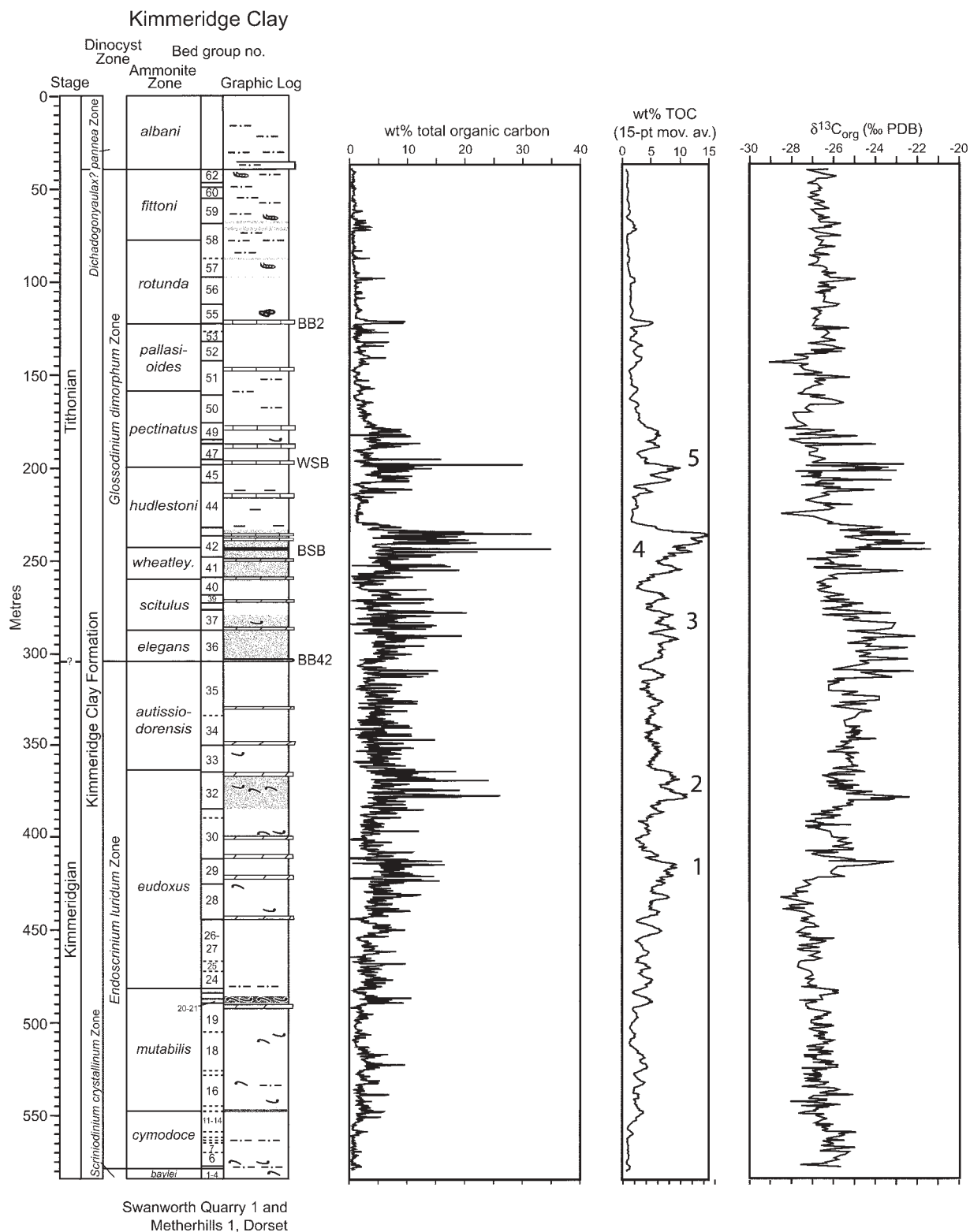


Fig. 6. Organic-carbon and carbon-isotope curves ($\delta^{13}\text{C}_{\text{org}}$) and proposed bed numbers for the Kimmeridge Clay, Dorset, England, after Morgans-Bell *et al.* (2001) and data from the Kimmeridge Drilling Project web site (<http://kimmeridge.earth.ox.ac.uk>). Note the five major, and several minor peaks in TOC. Smoothed data (15-point moving average) illustrate the five TOC-rich bands particularly clearly. Also noteworthy is the overall fall in $\delta^{13}\text{C}_{\text{org}}$ values from the *baylei* to the mid-*eudoxus* Zone, followed by a distinct shift to higher values and an isotopic profile punctuated by a number of positive excursions, generally correlative with high TOC values. The prominent excursion centred on the Blackstone Band (BSB) and the White Stone Band (WSB) should be noted. The $\delta^{13}\text{C}_{\text{org}}$ profile becomes distinctly less 'spiky' above the *pallasioides* Zone and is similar in character to that in the lowest part of the section. BB42 signifies Blake's Bed 42, tentatively fixed as the Kimmeridgian–Tithonian boundary; BB2 (minor TOC peak) signifies Blake's Bed 2. Detailed biostratigraphy has been given by Callomon & Cope (1995). Lithological symbols as in Fig. 2.

Trace elements (magnesium)

The most important controls on the content of magnesium substituted into the calcite lattice precipitated or secreted from sea water are composition of the enclosing fluid, particularly with respect to Mg/Ca ratio, and temperature, given that there are also species-dependent vital effects (e.g. Chave 1954; Katz 1973; Berner 1975; Mucci 1987). The Mg content of sea water is largely controlled by the balance between rates of fluvial supply and rates of removal into both biogenic carbonates and hot basalt during hydrothermal reactions at spreading ocean ridges (Wilkinson & Algeo 1989). Bulk carbonate geochemistry on pelagic carbonates of latest Jurassic–Cretaceous age has yielded rather scattered Mg data (Renard 1986). By contrast, skeletal calcite offers promise, as shown by the recent application of Mg/Ca stratigraphy and palaeothermometry utilizing Cenozoic benthic foraminifera (Lear *et al.* 2000). Mg/Ca palaeothermometry based primarily on belemnites, however, predates this study by several decades. Although there is petrographical evidence for repeated changes in precipitated carbonate mineralogy through Phanerozoic time, probably dependent on variations in marine Mg/Ca ratios among other factors (Sandberg 1985), the available record when coupled with modelling studies (Wilkinson & Algeo 1989) implies that such changes took place over time scales of many millions of years. Hence temperature change is the most likely factor controlling short-term (duration of ammonite zones or subzones) changes in the Mg/Ca ratios in Jurassic skeletal carbonates. Data on Mg/Ca ratios in belemnites, brachiopods and bivalves assembled by researchers in the former Soviet Union (Berlin *et al.* 1967; Yasamanov 1981) indicate relatively high temperatures in early Toarcian time and relatively low temperatures in the Oxfordian–Kimmeridgian interval. The detailed chemostratigraphical study of belemnites from the Toarcian sequence of Yorkshire places the abrupt Mg/Ca increase across the *tenuicostatum*–*falciferum* Zone boundary and the maximum in the mid-*exaratum* Subzone (McArthur *et al.* 2000a). Data from belemnites collected from northern Spain show a similar Mg/Ca increase across the *tenuicostatum*–*falciferum* Zone boundary (Rosales *et al.* 2001). Although at present there is little high-resolution work on Mg/Ca ratios in belemnites, and certainly no single-species investigations, this parameter may in future be of some use in local correlation when coupled with other geochemical tracers: the prerequisite, obviously, is for the fossils in question to have inhabited water masses with the same temperature structure. However, long time-series derived from widely separated localities across a range of palaeolatitudes could potentially indicate global climate change, even though absolute values of the Mg/Ca ratio for any particular interval would vary from place to place.

Trace elements (manganese)

The relative abundance of the carbonate-bound redox-sensitive element manganese has been explored with respect to the stratigraphy of certain Jurassic strata. The most significant example in Europe is the lower Toarcian sequence where, locally underlying or interbedded with carbon-rich shales, are beds of manganoan carbonates, attributed to the *falciferum* Zone and possibly the *tenuicostatum* Zone (Jenkyns *et al.* 1985): these mineral deposits are another sedimentary manifestation of the Oceanic Anoxic Event and are widespread in Central Europe (Austria, Germany, Hungary, Italy, Slovakia). The metal-rich carbonates belong to the system CaCO_3 – MgCO_3 – MnCO_3 – FeCO_3 , and the relative concentrations of the different divalent

cations are highly variable; in Hungary the deposits are economically viable, as has been the case elsewhere in Europe in the past. Although the source of the metals may be either continental or hydrothermal, transport of the relatively soluble Fe^{2+} and Mn^{2+} species was undoubtedly facilitated by the presence of a laterally extensive dysoxic to anoxic water column. The manganese-rich phases have been interpreted as early diagenetic (Polgári *et al.* 1991).

The stratigraphical distribution of acid-soluble manganese in the Winterborne Kingston section of Dorset shows a ‘spike’ in the cored section just below the TOC maximum in the basal *falciferum* Zone, where Mn values rise to a value in excess of 4000 ppm from a background of about 2000 ppm (Jenkyns, unpublished data). Manganese stratigraphy has also been employed in studies of the Jurassic pelagic carbonates of SE France by Corbin *et al.* (2000). Those workers documented major manganese excursions to higher values (typically from a background of a few hundred ppm to over 1000 ppm) in the upper Pliensbachian, lower Bathonian, upper Callovian (*athleta* and *lamberti* Zones) and Oxfordian sequences (*transversarium* and *bifurcatus* Zones). Two smaller-scale events in the *humphriesianum* and *garantiana* Zones of the Bajocian interval are also recorded. Similar relatively high manganese values are also recorded from the Kimmeridgian sequence of the same region (de Rafelis *et al.* 2001). The regional applicability of this local manganese stratigraphy is not established, although Corbin *et al.* (2000) attributed the elevated values to episodes of hydrothermal activity in the Tethys and Atlantic that affected the chemistry of global sea water. Clearly, however, the fact that some manganese may reside in or on clay-mineral species will complicate simple acid-soluble-manganese stratigraphy on bulk carbonates. Furthermore, the requirement for oxygen-depleted water masses to facilitate the advection of divalent manganese shows that its use as a chemostratigraphical index in carbonate sediments may be essentially regional except, perhaps, during an Oceanic Anoxic Event. In addition, the possibility of late diagenetic addition of Mn to carbonate phases has to be eliminated if manganese stratigraphy is to be meaningful.

Trace elements (strontium)

Strontium is principally supplied to the oceans by rivers and hydrothermal systems on and around oceanic spreading centres and removed by incorporation in biogenic carbonates, particularly skeletal aragonite whose Sr/Ca ratio is 2–6 times that of calcite (Graham *et al.* 1982). Diagenesis and dissolution of carbonates will add an additional flux to the oceans. Incorporation of strontium into biogenic calcites (planktonic foraminifera, coccoliths) is governed by the Sr/Ca ratio of the sea water from which they were secreted as well as by temperature, salinity, pH and other environmental and biological effects governing calcification rate (e.g. Lea *et al.* 1999; Stoll & Schrag 2000). Changes in the strontium flux to the oceans can be produced by decrease in the global fixation rate of shallow-water aragonitic material, linked to drowning of carbonate platforms and reefs or large-scale meteoric-water diagenesis of shelf carbonates during eustatic sea-level fall (Graham *et al.* 1982; Schlanger 1988; Stoll & Schrag 2001). Changes in Sr/Ca ratios in deep-sea carbonates through time have been demonstrated for the Cenozoic period (Graham *et al.* 1982; Stoll & Schrag 1998), and studies on bulk Mesozoic pelagic carbonates from oceans and outcrops reveal considerable long-term variation in this parameter (Renard 1986; Stoll & Schrag 1996, 2001). In Cretaceous deep-sea carbonates, Sr/Ca ratios show stratigraphically reproducible trends (Stoll &

Schrag 1996) whereas data from outcrops of coeval pelagic limestones from Italy and Spain correlate less well (Stoll & Schrag 2001); these latter facies, however, contain variable amounts of clay and even careful treatment before dissolution may not have removed all strontium substituted in phases other than calcite. In the case of cyclically bedded claystones and limestones from the Atlantic Cretaceous units, primary trends in Sr/Ca ratios have been substantially modified during burial diagenesis by movement of calcium carbonate from clay-rich to clay-poor sediments (T.D. Frank *et al.* 1999).

Bulk-carbonate data from the Jurassic sequence cover only its uppermost interval and reproducible trends have yet to be demonstrated (Renard 1986). Sr/Ca ratios from belemnites spanning the Pliensbachian–Toarcian boundary from Yorkshire increase across the *tenuicostatum*–*falciferum* Zone boundary, correlative with a rise in Mg/Ca ratios and a decrease in $\delta^{18}\text{O}$ ratios (McArthur *et al.* 2001a). Although a rise in water temperature during *exaratum* Subzone time could explain all these geochemical trends, the complexity of the Sr/Ca system in biogenic carbonates implies that other factors must also be considered. It is notable, for example, that widespread disintegration and drowning of Tethyan carbonate platforms took place around Pliensbachian–Toarcian boundary time (Bernoulli & Jenkyns 1974) and this loss of shallow-water sites would have decreased secretion and precipitation of aragonite and hence increased the Sr/Ca ratio in sea water.

Overall, it seems that Sr/Ca ratios in Jurassic skeletal calcites, carefully screened for the effects of diagenesis, might have potential for at least local stratigraphical correlation whereas bulk carbonates, with their ubiquitous component of clay, remain more problematic.

Carbon isotopes

Carbon-isotope stratigraphy began with the pioneering work of Scholle & Arthur (1980) on Cretaceous pelagic carbonates. They pointed out that, although the $\delta^{13}\text{C}$ composition of Recent oceans was water mass dependent to a degree and varied both vertically and laterally, intercontinental correlation of pelagic carbonates was possible for those parts of the record characterized by distinctive excursions to heavier or lighter values of $\delta^{13}\text{C}$. Because photosynthetic fixation of carbon in the ocean–atmosphere system preferentially incorporates ^{12}C into organic matter, the overall $\delta^{13}\text{C}$ value of sea water at any one time primarily reflects the partitioning of the global carbon pool between oxidized (carbonate, bicarbonate, carbon dioxide) reservoirs and reduced (primarily organic carbon) reservoirs. Global increases in the amount of living biomass or the amount of carbon buried in the sedimentary record will affect the isotopic composition of dissolved inorganic carbon in the oceans so as to cause an increase in $\delta^{13}\text{C}$ values; reduction in biomass, increase in oxidation of organic matter or any other flux of reduced carbon into the ocean–atmosphere system will cause the reverse. The stratigraphical association between a globally distributed record of carbon burial, registering an Oceanic Anoxic Event, and a positive carbon-isotope excursion is thus to be predicted (Scholle & Arthur 1980).

Early studies on carbon-isotope stratigraphy were primarily undertaken on deep-sea carbonates cored from the oceans or collected at outcrop (e.g. Berger & Vincent 1986). Subsequent work has utilized skeletal calcite and aragonite (Veizer *et al.* 1999). The fractionation factor between marine bicarbonate and calcite is small (c. +1‰), whereas for aragonite it is a little larger (c. +2.7‰); these effects appear to be broadly indepen-

dent of temperature and precipitation rate (Romanek *et al.* 1992). So-called ‘vital effects’, physiological processes such as respiration and the photosynthetic activity of symbionts, may also affect the $^{13}\text{C}/^{12}\text{C}$ ratio of a particular skeletal carbonate (e.g. Fig. 7). Furthermore, changes in the concentration of sea-water carbonate, perhaps dependent on shifts in the partial pressure of CO_2 , are also implicated in affecting $\delta^{13}\text{C}$ ratios in carbonates (Spero *et al.* 1997). The influence of diagenesis also needs to be carefully evaluated in each case (Marshall 1992): this is particularly evident in the case of negative carbon-isotope excursions, which may either reflect a real change in ocean chemistry or represent diagenetic artefacts caused by the introduction of an isotopically light cement. Despite these potentially significant factors, useful chemostratigraphical signals are commonly preserved, even if original isotopic values are modified to some degree.

The isotope curve has its greatest potential as a high-resolution correlative tool at those stratigraphical levels where it is characterized by distinctive shape and form. Carbon-isotope studies in the Jurassic period have concentrated on bulk samples of pelagic facies of the Alpine–Mediterranean domain (rosso ammonitico and associated facies), but some studies on the Jurassic sequences of northern Europe have also been undertaken, both on bulk carbonate and skeletal calcite. Unfortunately, however, such common macrofossils as ammonites, belemnites and oysters commonly give relatively scattered data, even when carefully screened for diagenetic alteration (Fig. 7). General $\delta^{13}\text{C}_{\text{carb}}$ trends for pelagic carbonates and belemnites through much of Jurassic time have been illustrated by Bartolini *et al.* (1996) and Podlaha *et al.* (1998), respectively. In the Lower Jurassic succession of the Basque Cantabrians, northern Spain, belemnite rostra give consistently heavier and presumably palaeoceanographically more reliable $\delta^{13}\text{C}_{\text{carb}}$ values than do brachiopods or the enclosing organic-rich hemipelagic carbonates (Rosales *et al.* 2001). The Jurassic $\delta^{13}\text{C}$ values determined and compiled by Gruszczynski (1998), based on analyses of ammonites, belemnites, bivalves, echinoderms, foramifera, nautiloids and bulk rock, follow the same general trends as those illustrated in Figure 7.

Future work will involve additional carbon-isotope stratigraphy of lacustrine and pedogenic carbonates (calcretes) carbonate phases in oolitic goethite as well as fossil wood and other terrestrial organic matter from shallow-marine and fluvial deposits (e.g. Yapp & Poths 1996; Ekart *et al.* 1999; Hesselbo *et al.* 2000a). Studies of Cretaceous and Tertiary examples have shown that correlation between the marine carbonate and continental record is possible when isotopic shifts characterize the whole of the ocean–atmosphere system (e.g. Koch *et al.* 1992; Hasegawa 1997; Gröcke *et al.* 1999).

In addition to carbonate samples, isotopic changes in the composition of organic matter, although applicable only to carbon-rich sequences, may also be of stratigraphical worth. Controls on the $\delta^{13}\text{C}$ composition of preserved organic matter are considerably more complex than those on carbonate and include, in addition to the isotopic composition of dissolved inorganic carbon in sea water, one or more of the following: (1) a change in the relative proportionality of marine and terrestrial organic carbon; (2) a change in primary producers to organisms exhibiting different selectivity against ^{13}C ; (3) changes in the levels of CO_2 in the ocean–atmosphere system; (4) post-burial bacterial reworking of the organic matter; (5) variations in the amount of ^{13}C -enriched sulphur-bound carbohydrate carbon preserved in the organic matter (Jenkyns & Clayton 1986, 1997; Hollander *et al.* 1991; Kenig *et al.* 1994; Sinninghe Damsté *et*

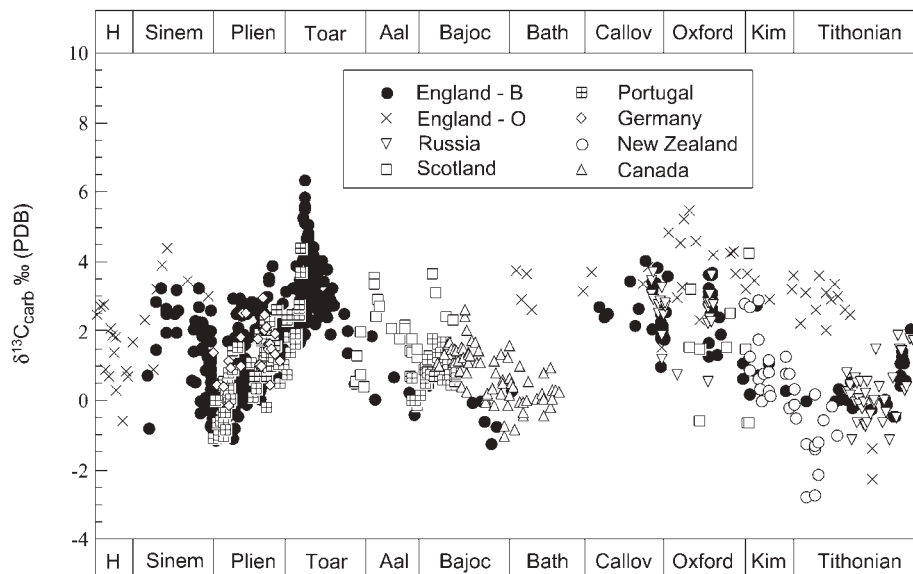


Fig. 7. Carbon-isotope plot for the Jurassic, based on diagenetically screened belemnites ($\text{Fe} < 150 \text{ ppm}$) from England (England-B), Scotland, Germany, Portugal, Russia, New Zealand and non-screened oysters from England (England-O). The latter dataset, although not as reliable as the former, is necessary to provide detailed coverage of the Callovian–Tithonian interval. The trends are interpreted as global. Data from Jones *et al.* (1994b, 1994c), Parkinson (1994), Podlaha *et al.* (1998), McArthur *et al.* (2000a) and Gröcke (2001). Significant features are the negative $\delta^{13}\text{C}$ excursion around the Sinemurian–Pliensbachian boundary and the positive excursion in early Toarcian time, a feature that is reproducible in bulk carbonate across Europe. Relatively low values define the Bajocian–Bathonian boundary interval and the Tithonian interval. The relatively high values of $\delta^{13}\text{C}$, characteristic of early Oxfordian time, derive from oysters whose carbon-isotope values generally plot above those of coeval belemnites, probably as a result of diagenesis or vital effects. Further work is necessary to determine whether apparent excursions are reproducible on a regional scale. Conflation of datasets from different faunal provinces, with different biostratigraphical schemes, will introduce some stratigraphical error. Duration of stages is plotted according to the number of subzone units.

al. 1998; Sælen *et al.* 2000). Also, in areas of vigorous upwelling, recycling of waters containing oxidized carbon may locally impart a more negative carbon-isotope signature than that typical of adjacent water masses, and such a signature could be transmitted to planktonic organic carbon and carbonate, as suggested for various Jurassic black shales (Küspert 1982; Hollander *et al.* 1991; Sælen *et al.* 1998). These complications may render the stratigraphical interpretation of the $\delta^{13}\text{C}_{\text{org}}$ record more problematic than the $\delta^{13}\text{C}_{\text{carb}}$ record.

Triassic–Jurassic boundary

Until very recently, the carbon-isotope data for the Triassic–Jurassic boundary interval, from both marine carbonates (McRoberts *et al.* 1997) and organic matter (McElwain *et al.* 1999), were of relatively low resolution. When contrasting bulk-carbonate ($\delta^{13}\text{C}_{\text{carb}}$) and bulk marine organic-matter ($\delta^{13}\text{C}_{\text{org}}$) curves have been derived from the same section in Austria, both signals have been interpreted as of dubious stratigraphical significance (Morante & Hallam 1996). New data from marine organic matter in NW Canada (Ward *et al.* 2001) and organic matter and carbonates from a marine section in Hungary (Pálffy *et al.* 2001) demonstrate the existence of a negative carbon-isotope excursion close to the system boundary. The same excursion is recognized in bulk organic matter from SW England and in terrestrial organic matter from East Greenland (Hesselbo *et al.* 2002) and, in both sections, the excursion corresponds to a level of abrupt biotic turnover. The widespread recognition of the excursion in many different facies and geological materials leads to the suggestion that it may make a suitable marker for definition of the boundary. The origin of the negative excursion in this case may be attributed either to a global collapse of

organic productivity (Ward *et al.* 2001) or to the emission of isotopically light ($\delta^{13}\text{C}$ c. -7‰) volcanogenic carbon dioxide coincident with massive extrusion of lavas of the Central Atlantic Magmatic Province (Hesselbo *et al.* 2002).

Hettangian–Sinemurian–Pliensbachian interval

The compilation of $\delta^{13}\text{C}$ values of oysters and belemnites from England and Portugal (Fig. 7) shows a possible negative excursion in Hettangian time followed by a positive excursion centred in mid-Sinemurian time and subsequently by a well-defined negative excursion around the Sinemurian–Pliensbachian boundary. This latter excursion, defined by belemnite data only, is discernible in material from English, German and Portuguese sections and has clear potential as a feature of chemostratigraphical use.

Pliensbachian–Toarcian interval

Pliensbachian carbon-isotope stratigraphy, based on studies of pelagic-carbonate sections in the Apennines of Italy, has been comprehensively investigated by Moretini (1998). Her data show a positive $\delta^{13}\text{C}_{\text{carb}}$ step of c. 0.5‰ from a background of c. 1.5‰ in the upper *jamesoni* Zone followed by a rise to a maximum in the upper *ibex* Zone of the Pliensbachian interval, where values reach a little more than 2.5‰ and then decay away into the *davoei* Zone. This *ibex* Zone relative maximum was also identified by Rosales *et al.* (2001) in belemnite rostra from the Basque–Cantabrian Basin of northern Spain. A carbon-isotope stratigraphy of the Pliensbachian–Toarcian boundary interval in Switzerland, Italy and Hungary was undertaken by Jenkyns & Clayton (1986). They documented, from bulk pelagic limestones,

a small positive $\delta^{13}\text{C}_{\text{carb}}$ excursion (of *c.* 1‰ from a background of *c.* 2‰) in the *subnodosus* Subzone of the *margaritatus* Zone, and this event was also identified by Morettini (1998) in her study of additional Italian and Spanish sections.

A larger positive excursion (a shift of *c.* 2‰ from a background of 2–2.5‰) during the early *falciferum* Zone was identified by Jenkyns & Clayton (1986). An extension of this work by Jenkyns *et al.* (1991) recorded the *falciferum* Zone positive $\delta^{13}\text{C}$ excursion from additional sections in Hungary and Austria. Subsequent work on British sections by Jenkyns & Clayton (1997) revealed this excursion in the lower *falciferum* Zone from bulk carbonate in the Junction Bed of Somerset and from coeval clay-rich limestones in the Winterborne Kingston Borehole in Dorset. This positive $\delta^{13}\text{C}_{\text{carb}}$ excursion is localized in the uppermost part of the *exaratum* Subzone according to data from belemnite rostra in the Jet Rock of Yorkshire (McArthur *et al.* 2000a). This latter occurrence is important as it gives the most refined date for the positive $\delta^{13}\text{C}$ excursion of early Toarcian time (Figs 2 and 5). Isotopic studies of the Mochras Borehole in Wales are also particularly instructive (Fig. 3) because they illustrate a broad positive excursion extending over the *tenuicostatum* and *falciferum* Zones, interrupted by an abrupt negative excursion centred in the *exaratum* Subzone. Again, this same $\delta^{13}\text{C}$ trend is illustrated by high-resolution data from belemnites in the Hawsker Bottoms and other sections in Yorkshire (McArthur *et al.* 2000a). Essentially this pattern defines two positive excursions, one centred in the upper *tenuicostatum* Zone and another centred around the *exaratum*–*falciferum* Subzone boundary. In these sections the stratigraphically higher positive $\delta^{13}\text{C}$ excursion immediately post-dates the TOC maximum.

The assignment of the early Toarcian positive $\delta^{13}\text{C}$ excursion to the upper part of the *serpentinus* Zone in the Subbetic Zone of Spain by Jiménez *et al.* (1996) was taken by them to suggest that the shift was diachronous across the Tethyan region and related to poor mixing of water masses. However, this apparent mismatch is more plausibly related to difficulties in correlation, at the subzonal level, between the Spanish and other sections, particularly as there are apparently at least two positive excursions over the lower Toarcian interval, if the Mochras section is diagnostic. In the Italian sections from the Marche–Umbrian Apennines studied by Morettini (1998), the $\delta^{13}\text{C}$ maximum was variously identified in the early, mid- and late *serpentinus* Zone, probably reflecting marked local differences in the rate of sedimentation and erosion during this interval. Maximum $\delta^{13}\text{C}$ values in belemnites from the Jet Rock of Yorkshire straddle the *exaratum*–*falciferum* Subzone boundary, which probably lies close to the middle part of the *serpentinus* Zone in the Spanish and Italian sections (Fig. 5). In the Basque–Cantabrian Basin belemnites give a maximum $\delta^{13}\text{C}$ value of 4.3‰ in the lower *serpentinus* Zone (Rosales *et al.* 2001).

In the Lusitanian Basin of Portugal, the negative $\delta^{13}\text{C}$ excursion, documented from stratigraphically expanded hemipelagic limestones and marls, characterizes the boundary between the *semicelatum* and the *serpentinus* Zones, and the subsequent positive excursion is centred in the middle part of the *serpentinus* Zone (Duarte 1998). In Portugal, the base of the *serpentinus* Zone is defined not by the first appearance of *Hildaites* but by the first appearance of *Harpoceratoides* (Elmi *et al.* 1989) and the zone is not exactly equivalent to that in the Subbetic ranges of Spain or in Italy. The isotope stratigraphy shows clearly, however, that the negative $\delta^{13}\text{C}$ excursion must be assigned to the lower *exaratum* Subzone in terms of British stratigraphical nomenclature (Fig. 5).

The $\delta^{13}\text{C}_{\text{org}}$ signatures through part of the lower Toarcian

sequence are also established from the work of Küspert (1982, 1983), Jenkyns & Clayton (1986, 1997), Hollander *et al.* (1991), Hesselbo *et al.* (2000a), Jenkyns *et al.* (2001) and Röhl *et al.* (2001). Küspert (1982, 1983) demonstrated the presence of a broad negative excursion in $\delta^{13}\text{C}_{\text{org}}$ values (from about –28 to –32‰) centred in the lower *exaratum* Subzone in sections from Yorkshire and southern France (Mende). A negative excursion in organic carbon, of similar magnitude and absolute values, was documented by Hollander *et al.* (1991) from a core through the Schistes Carton(s) of the Paris Basin, but there is no fine-scale biostratigraphy against which this event can be calibrated. Jenkyns & Clayton (1997), Hesselbo *et al.* (2000a) and Jenkyns *et al.* (2001) documented the same negative excursion in $\delta^{13}\text{C}_{\text{org}}$ through the Jet Rock as did Küspert (1982, 1983), but with more data points, and demonstrated that the negative shift began abruptly towards the close of the *tenuicostatum* Zone with lowest values attained in the early *exaratum* Subzone. Those workers also found a similarly structured negative excursion, in both $\delta^{13}\text{C}_{\text{org}}$ and $\delta^{13}\text{C}_{\text{carb}}$, in organic-rich shales from the Mochras Borehole. In both the Yorkshire (Jet Rock) and Mochras sections, the more negative $\delta^{13}\text{C}_{\text{org}}$ values generally correlate with the most carbon-rich part of the sequence (Figs 2 and 3). Similar chemostratigraphical patterns were found in the Posidonienschiefer of Germany by Küspert (1982, 1983) and Röhl *et al.* (2001). Van Kaam-Peters (1997) and Schouten *et al.* (2000) demonstrated that the negative excursion in the Posidonienschiefer was of similar magnitude in a range of organic geochemical biomarkers and hence probably reflected the carbon-isotope composition of near-surface waters.

Carbon-isotope stratigraphy through Toarcian organic-rich sections from the Southern Alps of Italy (Lombardian Basin) and the Italian Apennines, described by Jenkyns & Clayton (1986) and Morettini & Bartolini (1999), respectively, also contain a negative excursion, of *c.* 3‰, in $\delta^{13}\text{C}_{\text{carb}}$. On the basis of available ammonite stratigraphy, this excursion can be taken to correlate in time with the same event in northern Europe. A similar negative excursion in $\delta^{13}\text{C}_{\text{carb}}$, correlative with a maximum in TOC, was also recorded by Bellanca *et al.* (1999) from a sequence of Toarcian black shales and manganoan carbonates, of probable *falciferum* Zone age, cropping out elsewhere in the Southern Alps (Belluno Basin, Italy; Jenkyns *et al.* 1985). These sediments, reanalysed by Jenkyns *et al.* (2001), show an abrupt negative carbon-isotope excursion in both carbonate and organic carbon, and the isotopic profile is essentially identical to that from Yorkshire, allowing application of a notional north European ammonite biostratigraphy to the Italian section.

Looking at the Toarcian interval as a whole across Europe, a negative $\delta^{13}\text{C}$ excursion in organic matter and, locally, in carbonates characterizes the lower *exaratum* Subzone, and this level is relatively organic-carbon-rich with respect to sub- and suprajacent strata. Further, a positive $\delta^{13}\text{C}$ excursion in organic matter locally (Mochras Borehole) characterizes the *tenuicostatum* Zone, and a positive $\delta^{13}\text{C}$ excursion in organic matter, bulk carbonate and belemnite rostra characterizes the upper *exaratum* Subzone and is apparently traceable across northern and southern Europe (Fig. 5). Application of these chemostratigraphical indices to the section cored in the Winterborne Kingston Borehole indicates the definitive presence of the *exaratum* Subzone, even though it has not been proved palaeontologically (Jenkyns & Clayton 1997).

The same principles have also been applied to shallow-water platform carbonates of the Southern Alps of Italy (Woodfine *et al.* 2001). Recognition of a characteristic negative followed by a positive $\delta^{13}\text{C}_{\text{carb}}$ excursion has allowed definition of the *falciferum* Zone in a sequence generally devoid of stratigraphically useful

biota. In this instance the impact of the early Toarcian Oceanic Anoxic Event is illustrated by the development of a more clay-rich and sponge-rich cherty facies over the interval in question.

The $\delta^{13}\text{C}_{\text{org}}$ values of Toarcian organic matter that define the negative excursion, commonly in the range of -29 to -34‰ wherever they have been analysed in Europe, are unusual enough amongst Jurassic black shales to offer a potential correlative tool, even if sampling is too incomplete to illustrate the complete isotopic profile (Jenkyns 1988). $\delta^{13}\text{C}_{\text{org}}$ values of around -30‰ in certain levels of Toarcian black shales are recorded, in northern Europe, from England, France and northern Germany (Küspert 1982, 1983; Hollander *et al.* 1991; Jenkyns & Clayton 1997) and, in Tethyan Europe, from Austria–southern Germany, Greece (Ionian Zone and Pindos Zone: Kastelli Pelites and correlatives; Jenkyns 1988 and unpublished data), the Bakony Mountains of Hungary and the Marche–Umbrian Apennines and Southern Alps of Italy (Jenkyns & Clayton 1986, 1997; Vetö *et al.* 1997; Ebli *et al.* 1998; Morettini 1998). Whether or not all these low $\delta^{13}\text{C}_{\text{org}}$ values are unique to the lower *exaratum* Subzone, in terms of British stratigraphical usage, must in part relate to whether the controlling factors behind these particular carbon-isotope compositions are regional or local (see Jenkyns & Clayton 1986, 1997; van Kaam-Peters 1997; Sælen *et al.* 1998; Hesselbo *et al.* 2000a; Schouten *et al.* 2000). Assignment to the *exaratum* Subzone is, however, established for the north European examples. In Winterborne Kingston, $\delta^{13}\text{C}_{\text{org}}$ values of between -31 and -30‰ have been determined from the organic-rich part of the Lower Toarcian section (Jenkyns *et al.* 2001), further reinforcing the evidence for the presence of the (lower) *exaratum* Subzone.

Organic-rich shales of probable Toarcian age from the Arctic Slope of Alaska yield $\delta^{13}\text{C}_{\text{org}}$ values of between -33 and -31‰ (Kingak Shales; Magoon & Claypool 1984). Such low values are thus not solely a European phenomenon.

With regard to local versus regional controls on these characteristic $\delta^{13}\text{C}_{\text{org}}$ values, the recent work by Hesselbo *et al.* (2000a) on carbon-isotope signatures of terrestrial wood fragments from the marginal marine Toarcian sequence of Bornholm, Denmark, is particularly significant in that it has revealed the same negative excursion as seen in marine organic matter, albeit with higher absolute values. These data suggest that the whole of the exchangeable carbon reservoir in the ocean–atmosphere system underwent a change in isotopic composition, which rules out the influence of local oceanographical effects. Specifically, Hesselbo *et al.* (2000a) suggested that dissociation of gas hydrates ($\delta^{13}\text{C}_{\text{methane}}$ *c.* -60‰) in continental-margin sediments during a period of relative global warmth, realignment of bottom currents and/or regional extensional tectonics led to the observed isotopic response, which must necessarily have been a global phenomenon. After this abrupt and apparently rapid negative $\delta^{13}\text{C}$ shift, there was a more gradual return to more positive values because of a steady transfer of excess organic carbon into the burial environment as was the case before the putative release of methane from gas hydrates.

Sections through Tethyan pelagic limestones and British shelf carbonates from Mochras (Fig. 3) and Winterborne Kingston show a small positive $\delta^{13}\text{C}_{\text{carb}}$ excursion of *c.* 1‰ in the *bifrons* Zone (Jenkyns & Clayton 1986, 1997). This excursion may prove to be a stratigraphically reproducible feature.

Aalenian–Bajocian interval

The work of Bartolini *et al.* (1996, 1999) demonstrated the presence of a small positive carbon-isotope excursion, from

about 2.5 to 3.5‰ in $\delta^{13}\text{C}_{\text{carb}}$, in the middle part of early Bajocian time in a pelagic-carbonate section in the Marche–Umbrian Apennines. More precise dating of this event, by Corbin (1994) through a well-dated section in the Digne area of southern France and by Bartolini & Cecca (1999) from another section in Marche–Umbria, showed that $\delta^{13}\text{C}$ values increase during the *laeviscula* Zone to peak in the *sauzei* Zone; after a decline in the lower *humphriesianum* Zone values rise again in the higher part of that Zone. This positive excursion has also been identified from a sequence of redeposited radial calcitic oolites in the Belluno Trough, Southern Alps, Italy (Zempolich & Erba 1999). More work is needed to define this excursion in other well-dated sections. In the Italian section there is a stratigraphical association of the positive excursion with more chert-rich lithologies, suggestive of increases in radiolarian abundance and more nutrient-rich waters at this time (Bartolini *et al.* 1999).

New data from belemnites from the Bearreraig section in the Isle of Skye also show a sharp $\delta^{13}\text{C}$ peak in the *murchisonae* Zone (Aalenian time) and a broad $\delta^{13}\text{C}$ maximum in the *laeviscula*, *sauzei* and *humphriesianum* Zones (Fig. 8). In both cases values rise from a background of 1 – 1.5‰ to *c.* 3.5‰ . The stratigraphically higher excursion in the Scottish section clearly has regional significance. Probable negative excursions are present close to the limit of Toarcian and Aalenian time and around the *discites*–*ovalis* zonal boundary.

Callovian–Oxfordian interval

A number of sections through the Callovian–Oxfordian sequence in France, Italy and Switzerland have shown the presence of several small-scale $\delta^{13}\text{C}$ excursions registered in pelagic carbonate (Bartolini *et al.* 1996, 1999; Jenkyns 1996; Weissert & Mohr 1996; Cecca *et al.* 2001). Jenkyns (1996) and Cecca *et al.* (2001) recorded a single peak within the lower–middle Callovian sequence of, respectively, the Southern Alps of north Italy and western Sicily, but the sections are extremely condensed. Bartolini *et al.* (1996, 1999) tentatively recognized a double $\delta^{13}\text{C}$ peak within the Callovian sequence of a more expanded but less well-dated section in the Italian Apennines. This they suggested may correlate with the two excursions in $\delta^{13}\text{C}_{\text{org}}$, in the *calloviense* and lower *jason* Subzones, respectively, illustrated by Kenig *et al.* (1994) from the Kellaways Formation and the Oxford Clay of central England. As noted above, this latter horizon is characterized by a TOC maximum. Carbon-isotope data from macrofossils (ammonites, belemnites, bivalves) through the Oxford Clay are relatively scattered and do not evince obvious trends, although relatively high values ($\delta^{13}\text{C}$ *c.* 5‰) are recorded from bivalves in the lower *jason* Subzone (Anderson *et al.* 1994). Although Kenig *et al.* (1994) specifically excluded secular changes in the carbon-isotope composition of the dissolved inorganic carbon pool as an explanation for the positive shifts of $\delta^{13}\text{C}_{\text{org}}$, in the Oxford Clay, the regional extent of a mid- to early Callovian positive $\delta^{13}\text{C}_{\text{carb}}$ excursion/s shows that this explanation needs to be reconsidered.

Jenkyns (1996) documented a distinct $\delta^{13}\text{C}$ excursion (from about 2.5 to 3.5‰) in the *transversarium* Zone (partly correlative with the *glosense* Zone; Fig. 1) of sections from Italy and southern France, and this excursion, although not resolved to zonal level, is almost certainly shown in the Italian data of Bartolini *et al.* (1996). Weissert & Mohr (1996) also illustrated this excursion in strata from eastern Switzerland, and Bill *et al.* (1995) recorded it in crinoid and echinoid skeletal material from sequences of *transversarium* Zone age in the Swiss Jura, although the details of the zonal stratigraphy are not unambiguous

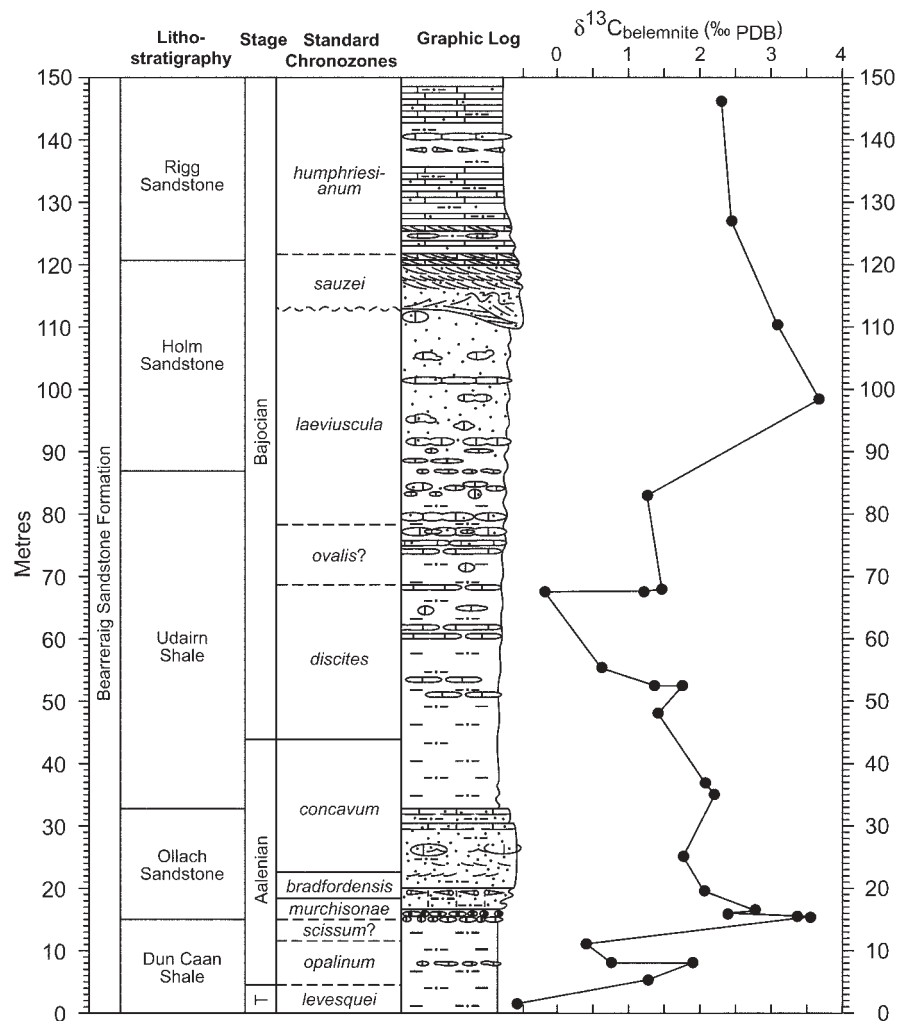


Fig. 8. Lithological section through the Bearerraig Sandstone, Trotternish, Isle of Skye, Scotland, showing carbon-isotope data from diagenetically screened belemnites (Fe < 150 ppm). The positive $\delta^{13}\text{C}$ excursions should be noted in the *murchisonae* and *laeviuscula* Zones, the latter correlating with patterns seen elsewhere in Europe. Isotopic data in Gröcke (2001); biostratigraphy after Morton & Hudson (1995). Lithological symbols as in Fig. 2.

(Jenkyns 1996). A subdued peak in $\delta^{13}\text{C}$ values (rising from a background of c. 3‰ to a maximum of c. 4‰), based on brachiopod shell material, is also recognized in the *transversarium* Zone of central Poland (Hoffman *et al.* 1991). Belemnites from the same area show a broadly similar trend, although their $\delta^{13}\text{C}$ values are some 2.5–3‰ lower than those of coeval brachiopods, perhaps as a result of different ‘vital effects’ in either or both of these organisms (Wierzbowski 2002). The positive excursion correlates with the onset of deposition of organic-rich shales in a number of localities around the world (Jenkyns 1996); in Italian sections there is an association with more chert-rich lithologies, suggestive of increases in radiolarian abundance and more nutrient-rich waters during this interval (Bartolini *et al.* 1999). Brachiopod-based curves from Poland and southern Germany show a $\delta^{13}\text{C}$ maximum in the *bimmmamatum* (equivalent to *rosenkrantzi*) Zone (Pisera *et al.* 1992).

Values of $\delta^{13}\text{C}$ in excess of 5‰ are determined from upper Callovian–mid-Oxfordian oysters from Britain (Fig. 7), and relatively high values are also recorded from coeval belemnites from Russia (Podlaha *et al.* 1998; Barskov & Kiyashko 2000). Very high-resolution studies of bulk carbonate across the *transversarium* Zone from sections in the Jura Mountains and Helvetic Alps of Switzerland and the Vocontian Basin of SE France ($\delta^{13}\text{C}_{\text{carb}}$ and $\delta^{13}\text{C}_{\text{org}}$) show a pronounced negative excursion of 1–3‰, locally followed by a positive excursion in $\delta^{13}\text{C}_{\text{carb}}$ to 3‰ then a decay to background values of c. 2‰ (Padden 2001;

Padden *et al.* 2001). As with the negative excursion in the *exaratum* Subzone of the Toarcian interval, this similar isotopic shift has been explained as due to dissociation of gas hydrates from continental-margin sediments (see Hesselbo *et al.* 2000a). The belemnite data from this interval (Fig. 7) are too scattered to indicate distinct trends.

Kimmeridgian–Tithonian interval

The $\delta^{13}\text{C}_{\text{org}}$ record through the type Kimmeridge Clay of Dorset (Morgans-Bell *et al.* 2001; Fig. 6) indicates a declining trend from the *cymodoce* to the mid-*eudoxus* Zone, followed by a step up from average values of c. –28‰ to c. –25‰ and a subsequent peak at c. –23‰ (the mid-*eudoxus* positive shift). There is also a fundamental change in the nature of the isotopic curve at this level: below, $\delta^{13}\text{C}_{\text{org}}$ values show variability typically in the range of 1–2‰ and the curve is coherent and well defined; above, values are much more variable and the curve more ‘spiky’. A notable feature is the difference in correlation between values of total organic carbon and $\delta^{13}\text{C}_{\text{org}}$ in these two parts of the section. From the *baylei* Zone to the mid-*eudoxus* Zone the correlation is broadly negative. The reverse (i.e. positive) relationship is apparent above the mid-*eudoxus* Zone, a phenomenon also observed, albeit with smaller datasets, by Huc *et al.* (1992), Van Kaam-Peters *et al.* (1998) and Sælen *et al.* (2000) and variously interpreted.

From the mid-*eudoxus* interval upwards, $\delta^{13}\text{C}_{\text{org}}$ values increase somewhat, as do the TOC values. Sections of organic-rich sediment with relatively high $\delta^{13}\text{C}_{\text{org}}$ values are present in the stratigraphical vicinity of the Nannocardioceras Beds (*eudoxus* Zone: $\delta^{13}\text{C}_{\text{org}}$ values rising to *c.* -22.5% from a background of *c.* -26%), the Blackstone Band (top of *wheatleyensis* Zone, base of *hudlestoni* Zone: $\delta^{13}\text{C}_{\text{org}}$ values rising to *c.* -23% from a background of *c.* -27%), and a more well-defined peak of similar magnitude and similar absolute values is located around the White Stone Band (top of *hudlestoni* Zone, base of *pectinatus* Zone). A number of other peaks of similar relative magnitude and absolute values are present in the upper *autissiodorensis*, *elegans* and *scitulus* Zones. The overall trend, however, upwards from the *elegans* Zone is towards lower carbon-isotope values.

The mid-*eudoxus* positive shift is also registered in the $\delta^{13}\text{C}_{\text{carb}}$ values of pelagic–hemipelagic carbonates from the Helvetic Nappes of eastern Switzerland, northern Tethys (Weissert & Mohr 1996; Padden 2001), and is clearly a regional event of potential use for correlation. Because of the widespread nature of this event, it cannot be interpreted as related to local oceanographical conditions, such as increases in productivity in the water masses in and around the Late Jurassic Wessex Basin, or to stratigraphical changes in the relative abundance of different components in the organic matter. This positive shift must reflect the overall isotopic composition of dissolved inorganic carbon in European (?global) Kimmeridgian sea water. Consequently, it is most simply interpreted as the isotopic response to increases in organic-carbon burial in north European and possibly other Kimmeridgian–Tithonian basins, beginning in the mid-*eudoxus* Zone as clearly reflected in the organic carbon profile (Fig. 6). This interpretation could equally explain the positive relationship between TOC and $\delta^{13}\text{C}_{\text{org}}$ above the mid-*eudoxus* Zone.

However, whether or not the other excursions similarly reflect the overall isotopic composition of dissolved inorganic carbon in Kimmeridgian–Tithonian sea water, or whether they relate to high productivity of phytoplankton and consequent local enrichment of a near-surface water mass in $\delta^{13}\text{C}$, or indeed either of these palaeoceanographical effects, is not established, although the former interpretation has the virtue of simplicity. Sælen *et al.* (2000) favoured productivity variations of the phytoplankton, accompanied by a change between calcareous and organic-walled species, as a first-order control on both $\delta^{13}\text{C}_{\text{org}}$ and TOC. Van Kaam-Peters *et al.* (1998) noted that individual biomarkers show smaller changes in their $\delta^{13}\text{C}$ values than does $\delta^{13}\text{C}_{\text{org}}$, indicating a change in the nature of the preserved organic matter through the section; they attributed the relatively high $\delta^{13}\text{C}$ values of the Blackstone and similar lithologies to the presence of enhanced quantities of isotopically heavy sulphurized carbohydrates.

Additional carbon-isotope stratigraphy through coeval carbonate sequences will establish the regional significance or otherwise of these post-mid-*eudoxus* Kimmeridgian–Tithonian chemostratigraphical trends in carbon-isotope values. In this regard, extant $\delta^{13}\text{C}_{\text{carb}}$ data from Kimmeridgian–Tithonian pelagic to hemipelagic carbonates from the Swiss Alps, Southern Alps (Italy), western Sicily and neighbouring regions do not compare well with the $\delta^{13}\text{C}_{\text{org}}$ record from the Kimmeridge Clay. The Tethyan signal shows a steady monotonic decline in $\delta^{13}\text{C}_{\text{carb}}$ values, from *c.* 2–2.5 to 1.5‰, during Tithonian time (Weissert & Channell 1989; Cecca *et al.* 2001; Padden 2001). These discrepancies may indicate increasing lack of exchange between waters of the north European Kimmeridge Clay basin and the seaways and oceans to the south and west as well as stratigraphical changes in the nature of the Kimmeridgian–Tithonian organic matter. The $\delta^{13}\text{C}_{\text{carb}}$ curve from Cuba (Gruszczynski 1998) more closely follows the aforemen-

tioned Tethyan isotope trend, particularly with respect to a positive shift of variable magnitude close to the Kimmeridgian–Tithonian boundary, than that of the Kimmeridge Clay of Dorset. However, the Cuban record is too low resolution for accurate comparison.

British belemnites typically give $\delta^{13}\text{C}$ values of 0–1‰ in the two preceding stages but values increase at the end of Jurassic time. Kimmeridgian–Tithonian belemnites from New Zealand plot on a similar trend (Fig. 7).

Nitrogen isotopes

Nitrogen-isotope ($\delta^{15}\text{N}$) ratios can be determined from organic matter and may have a potential role in the chemostratigraphy of black shales. Stratigraphical variation through time has been demonstrated for the *falciferum* Zone of the Toarcian interval by Jenkyns *et al.* (2001), who documented a positive excursion in the lower *exaratum* Subzone, approximately coincident with the negative excursion in $\delta^{13}\text{C}_{\text{org}}$ and maximum values of TOC. This excursion, illustrated by the British sections from Hawsker Bottoms, and the Mochras and Winterborne Kingston Boreholes, rises from background $\delta^{15}\text{N}$ values of *c.* -1.5% to peak at around 1.5–2‰, then decay to *c.* -1.5% (Fig. 9). Similar $\delta^{15}\text{N}$ trends are present in a Toarcian Tethyan black-shale section from the Belluno Basin, Southern Alps, Italy (Jenkyns *et al.* 2001).

Interpretation of these trends may be made with reference to studies of Recent and sub-Recent sediments demonstrating that nitrogen-isotope values are water mass dependent (e.g. Altabet & Francois 1994; Altabet *et al.* 1995; Holmes *et al.* 1997; Pride *et al.* 1999). The key chemostratigraphical association is that of the higher $\delta^{15}\text{N}$ values with the higher values of TOC in the *falciferum* Zone. Although increasing values of TOC are typically viewed as reflecting relatively enhanced productivity, dilution by other sedimentary components may change through time, as may the degree of preservation of the organic matter. However, given the regional distribution of these Toarcian black shales, an increase in productivity, at least or organic-walled plankton and possibly bacteria, seems likely. Quaternary–Recent sediments showing a positive relationship between TOC and $\delta^{15}\text{N}$ are known from a number of upwelling areas where organic productivity is high and the underlying water masses are oxygen depleted (Ganeshram *et al.* 2000). In these areas denitrification takes place, a process involving the oxidation of falling planktonic organic matter by dissolved nitrate and its reduction to elemental dinitrogen. Preferential uptake of the lighter isotope ^{14}N during this reaction leads to water mass enrichment in ^{15}N , and upwelling relays this chemical signature in the remaining dissolved nitrate to the photic zone where the nutrient can be utilized by the planktonic and bacterial population and subsequently transmitted into the sedimentary record. Such a process is inferred to have taken place during early *exaratum* Subzone time across much of Europe during the early Toarcian Oceanic Anoxic Event (Jenkyns *et al.* 2001).

Given that the nitrogen-isotope signatures are water mass dependent, their use in high-resolution stratigraphical correlation is likely to be local rather than regional. In the case of the Toarcian interval, the $\delta^{15}\text{N}$ maximum does not exactly correlate with the TOC maximum in the *exaratum* Subzone in the sections examined to date, and the relatively elevated organic carbon values are deemed the more reliable stratigraphical index.

Oxygen isotopes

Oxygen-isotope stratigraphy of Paleogene to Recent deep-sea carbonates and their constituent calcareous nanno- and micro-

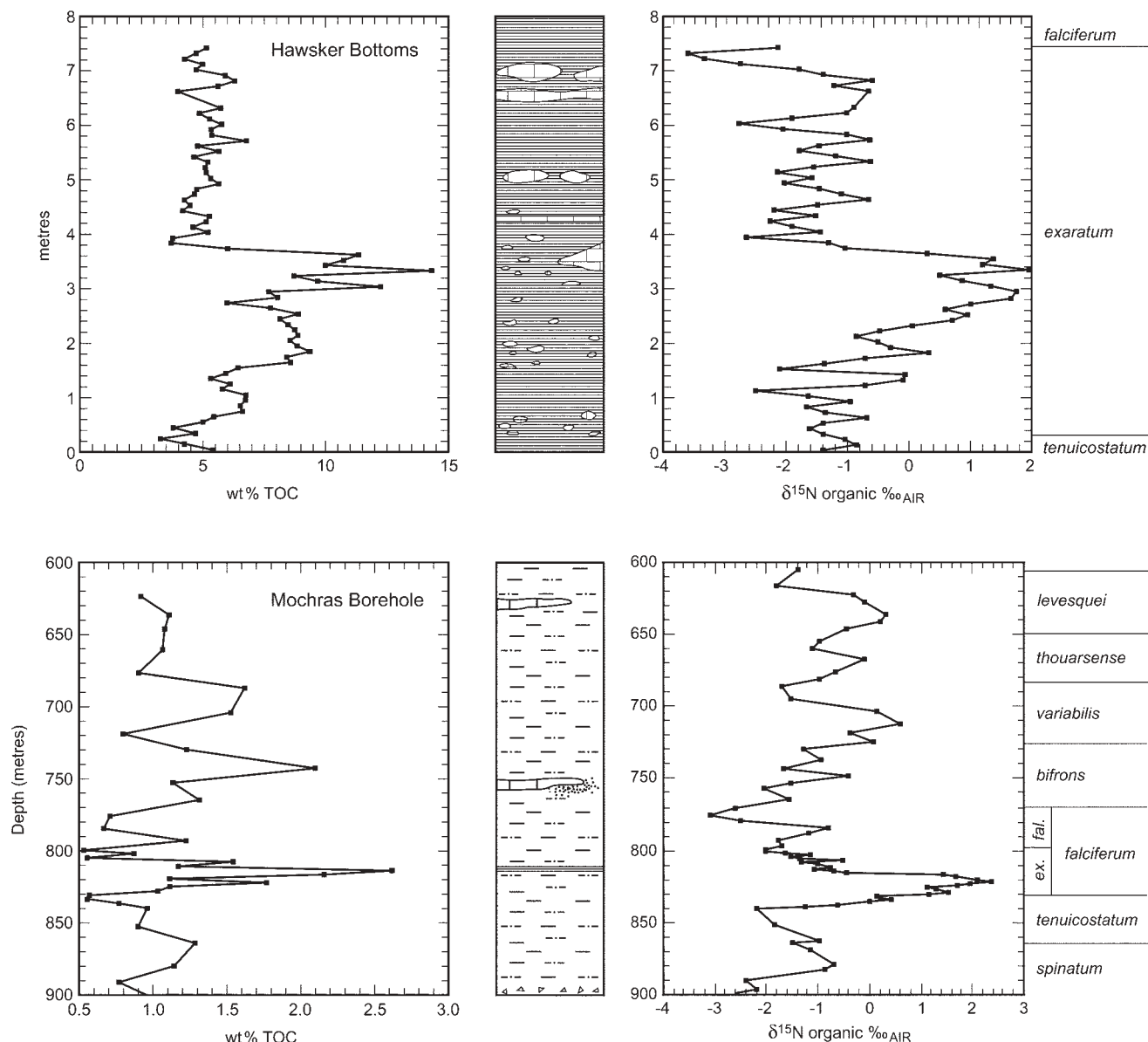


Fig. 9. Nitrogen-isotope curve for the lower Toarcian sequence (Jet Rock), Hawsker Bottoms, near Robin Hood's Bay, Yorkshire, England and the Mochras Borehole, Gwynedd, Wales. The general correlation with wt% TOC should be noted. Such a correlation probably reflects an increase in productivity of organic-walled plankton related to denitrification and upwelling of an oxygen-depleted subsurface water mass. Subsequent transmission of the isotopic signature into the sediment must then have taken place. Similar nitrogen-isotope profiles are recorded from other sections in England and Italy (Jenkyns *et al.* 2001). Lithological symbols as in Fig. 2.

fossils is well developed because of the presence of clearly defined and reproducible signals. Such signals primarily reflect the oxygen-isotope composition of the sea water from which the skeletal material was secreted. During Neogene time, particularly, $\delta^{18}\text{O}$ values of sea water were greatly influenced by Antarctic ice volume, whereas for Mesozoic time, usually viewed as predominantly warm and equable, this factor is generally ignored (Hudson & Anderson 1989; Zachos *et al.* 1994). Additional controls on the $\delta^{18}\text{O}$ values of carbonates relate to the evaporation-precipitation balance in sea water and palaeotemperature, both potentially dependent on latitude and climate patterns. Furthermore, with older material, particularly if exposed on land, diagenesis is a potentially severe problem because of the interchange between interstitial waters and carbonates. Introduction of meteoric water will cause major isotopic readjustment of

carbonate phases, as will recrystallization at progressively higher temperatures in the burial-diagenetic environment (Marshall 1992). Unlike carbon, the ratio of oxygen in pore waters to oxygen in calcareous sediment is relatively high (Scholle & Arthur 1980).

Most work on oxygen isotopes in Jurassic and older deposits has concentrated on skeletal material (e.g. Veizer *et al.* 1999), although long time-series derived from bulk pelagic carbonates may in the future yield meaningful trends, as they do with Cretaceous samples (Hudson & Anderson 1989; Jenkyns *et al.* 1994; Clarke & Jenkyns 1999). A considerable body of literature on oxygen-isotope values of Jurassic belemnites was generated in the 1960s and 1970s by workers in the former Soviet Union (e.g. Berlin *et al.* 1967; Naydin & Teys 1976) and in Europe (e.g. Fritz 1965), although the density of coverage and level of

stratigraphical control was not particularly high and the question of vital effects, possible migration of the animals through the water column and diagenetic alteration largely unresolved (Spaeth *et al.* 1971; Veizer 1974; Veizer & Fritz 1976). However, as shown by the exhaustive and painstaking study of Stevens & Clayton (1971), $\delta^{18}\text{O}$ values of belemnites show considerable scatter even if the fossils derive from the same stratigraphical horizon and lack evidence for diagenetic alternation, so that detailed chemostratigraphical correlation is impossible. More recent studies have only reinforced this conclusion (Anderson *et al.* 1994).

None the less, reproducible long-term trends in $\delta^{18}\text{O}$ may be discernible. A recent compilation of oxygen-isotope ratios in belemnites through the whole of the Jurassic sequence, largely derived from Jones (1992), was given by Podlaha *et al.* (1998), and a slightly different dataset drawn from areas of similar palaeolatitude, presumably reflecting similar palaeotemperatures at any one time, is illustrated in Fig. 10 (Gröcke 2001). The isotopic determinations of oysters and belemnites, primarily from northern Europe, illustrates a rise in $\delta^{18}\text{O}$ values from the basal Sinemurian (*c.* -1‰) to peak in Aalenian–Bajocian time (*c.* 1‰) then decline from the Callovian–Oxfordian boundary into Tithonian time (*c.* -2‰). Comparable values for Kimmeridgian–Tithonian time are known from southern Europe (Mallorca, Balearic Islands; Price & Sellwood 1994). The Hettangian and lower Toarcian units buck the trend, however, by evincing sharp negative excursions to lower values. An excursion to higher oxygen-isotope values is characteristic of the Callovian–Oxfordian boundary, particularly evident in data from Russia (Riboulleau *et al.* 1998; Barskov & Kiyashko 2000) and parts of Poland (Gruszczynski 1998). These patterns, if they prove to be globally reproducible, may be interpreted in terms of palaeotemperature change (highest palaeotemperature is indicated by low-

est values of $\delta^{18}\text{O}$) with relatively high temperatures in Hettangian and early Toarcian time and lowest temperatures in mid- to late Jurassic time. Palynological data from the southern North Sea region support the interpretation of relatively low palaeotemperatures around the Callovian–Oxfordian boundary (Abbink *et al.* 2001).

However, given that the Hettangian results derive from oysters, and these may register different vital effects and diagenetic imprints from belemnites, the palaeotemperature optimum in early Toarcian time (mid-*exaratum* Subzone from $\delta^{18}\text{O}$ values in belemnites from Yorkshire) is deemed the more secure, particularly as it is supported by the maximum in Mg/Ca ratios in belemnites of this age (McArthur *et al.* 2000a). Toarcian belemnites of early *serpentinus* Zone age from the Basque–Cantabrian Basin give minimum $\delta^{18}\text{O}$ values when compared with Pliensbachian counterparts (Rosales *et al.* 2001), indicating that these isotopic signals are regionally reproducible. Further support for the interpretation that these broad $\delta^{18}\text{O}$ trends largely reflect Jurassic palaeotemperature comes from the good correspondence to climatic trends, Callovian–Oxfordian boundary ‘cold snap’ excepted, adduced from the abundance of warmth-loving *Classopollis* pollen in the former Soviet Union (Vakhrameyev 1982).

Sulphur isotopes

The sulphur-isotope composition of sea water predominantly reflects the partitioning of sulphur between oxidized (sulphate) reservoirs and reduced (predominantly sulphide) reservoirs. Bacterial sulphate reduction involves preferential incorporation of the lighter isotope ^{32}S relative to ^{34}S ; hence an increase in rates of sulphide formation would produce higher $\delta^{34}\text{S}$ values in sea

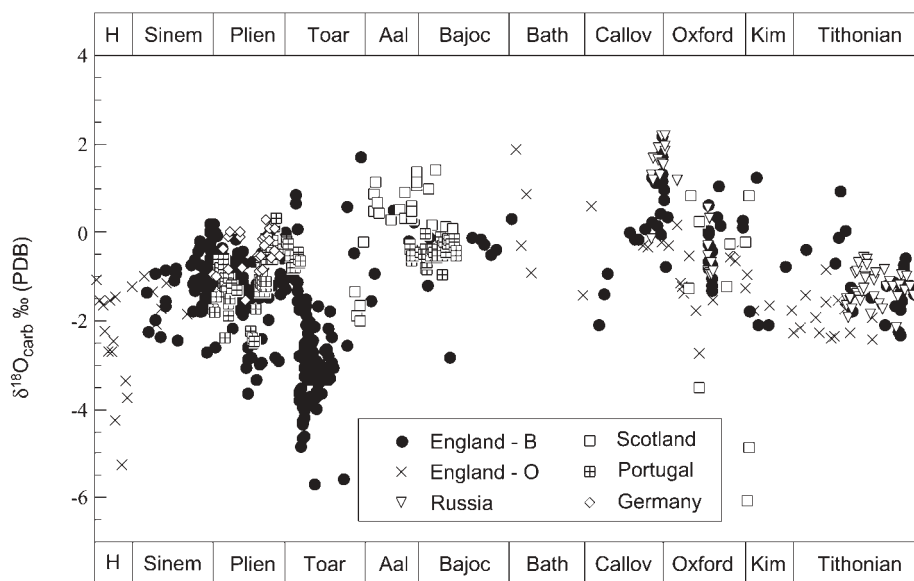


Fig. 10. Oxygen-isotope plot for the Jurassic, based on diagenetically screened ($\text{Fe} < 150 \text{ ppm}$) belemnites (B) from England, Scotland, Germany, Portugal and Russia, and non-screened oysters (O) from England. The latter dataset, although not as reliable as the former, is necessary to provide detailed coverage of the Callovian–Tithonian interval. The areas selected were relatively close to one another during Jurassic time and isotopic and temperature characteristics of the water masses should have been similar. Data from Jones *et al.* (1994b, c), Parkinson (1994), Podlaha *et al.* (1998), McArthur *et al.* (2000a) and Gröcke (2001). Significant features recorded in belemnites are low values of $\delta^{18}\text{O}$ in early Toarcian time. The data deriving from Hettangian oysters are probably influenced by diagenesis or vital effects. A general trend towards heavier values characterizes the Sinemurian–Bajocian interval; a general trend towards lighter values characterizes the Bajocian–Tithonian interval. Conflation of datasets from different faunal provinces, with different biostratigraphical schemes, will introduce some stratigraphical error. Duration of stages is plotted according to the number of subzone units (Fig. 1).

water. At present the world ocean is isotopically homogeneous with respect to sulphur-isotope ratios (Rees *et al.* 1978).

There are few data published on sulphur isotopes from sulphate in Jurassic sediments, although a high-resolution curve, derived from marine barite, now exists for the Cenozoic sequence (Paytan *et al.* 1998). A promising approach has utilized sulphate substituting for carbonate in Miocene microfossil tests (Burdett *et al.* 1989), Cretaceous limestones (Ohkouchi *et al.* 1999) and Carboniferous brachiopods (Kampschulte *et al.* 2001). Evaporites also give good results but typically lack high-resolution biostratigraphy and may have precipitated in restricted water bodies whose isotopic composition does not reflect that of the world ocean. The sedimentary sulphur cycle is coupled with the carbon cycle because both are sensitive to changing redox conditions. For example, the observed positive $\delta^{34}\text{S}$ shift at the Cenomanian–Turonian boundary can be related to selective withdrawal of ^{32}S during bacterial pyrite fixation consequent upon widespread deposition of black shales (and coincident positive $\delta^{13}\text{C}$ shift) during the Oceanic Anoxic Event (Ohkouchi *et al.* 1999). Similar phenomena should have characterized the early Toarcian Oceanic Anoxic Event, but the only available Jurassic $\delta^{34}\text{S}$ profiles across this interval derive from organic-rich bulk sediment and probably largely reflect the isotopic composition of variable quantities of included diagenetic pyrite (Vetö *et al.* 1997; Ebli *et al.* 1998). The extant Aalenian–Tithonian $\delta^{34}\text{S}_{\text{sulphate}}$ curve, derived from skeletal (e.g. belemnites) and bulk carbonates (Strauss 1999), is too patchy at present to allow detailed interpretation.

Strontium isotopes

The modern $^{87}\text{Sr}/^{86}\text{Sr}$ sea-water ratio of 0.7092 is primarily determined by the balance between continent-derived and mantle-derived strontium. Early segregation of continental crust left it with high rubidium/strontium ratios relative to the mantle. Because ^{87}Rb passes to ^{87}Sr via β -decay, continental rocks today have relatively higher average $^{87}\text{Sr}/^{86}\text{Sr}$ ratios than do mantle rocks. Consequently, fluvial $^{87}\text{Sr}/^{86}\text{Sr}$ ratios average 0.7119 and sea-floor hydrothermal fluids circulating through basaltic crust average $^{87}\text{Sr}/^{86}\text{Sr}$ of 0.7035 (Palmer & Edmond 1989). A buffering effect is produced by the return into the oceans of old marine strontium from dissolution or recrystallization of carbonate sediments and limestones ($^{87}\text{Sr}/^{86}\text{Sr}$ c. 0.707–0.709).

Strontium-isotope stratigraphy is founded on three guiding principles (Burke *et al.* 1982; Palmer & Elderfield 1985; Elderfield 1986; McArthur 1994; Veizer *et al.* 1997). First, it is assumed that the $^{87}\text{Sr}/^{86}\text{Sr}$ ratio in sea water always has been, as it is at present, homogeneous throughout the oceans, this being a consequence of the long residence time of strontium compared with the short mixing times of oceanic water masses. Second, it is assumed that the $^{87}\text{Sr}/^{86}\text{Sr}$ ratio has varied systematically throughout geological time. Third, it is assumed that this isotopic ratio is accurately recorded by calcium-bearing minerals precipitated from sea water.

The first high-resolution strontium-isotope curve for the Jurassic was produced by Jones *et al.* (1994b, c), who analysed a series of diagenetically screened belemnites and oysters from the British successions, primarily Dorset and Yorkshire; earlier attempts (e.g. Faure *et al.* 1978) lacked sufficient data points and stratigraphical resolution to define the isotopic profile. High-resolution curves now exist for older periods of geological time (Veizer *et al.* 1999). Diagenetic screening of Jurassic skeletal material involved the rejection of samples with > 150 ppm Fe, as these were considered likely to have suffered isotopic

exchange registered by the precipitation of post-depositional ferroan calcite in the fossil guard or shell. Bulk-rock samples give much more scattered data (Koepnick *et al.* 1990), although careful leaching protocols can eliminate potentially contaminating phases such as clay minerals (Bailey *et al.* 2000). The original $^{87}\text{Sr}/^{86}\text{Sr}$ ratios of Jones *et al.* (1994b, c), with additions from Scotland, Germany, Portugal, Russia, Canada and New Zealand (Parkinson 1994; Gröcke 2001), are illustrated in Fig. 11. Critical data are still missing for the Bathonian–Callovian and upper Kimmeridgian sequences, and the amount of scatter in the data derived from Upper Jurassic sections is too great for comfort. It is not clear whether this data scatter is related to analysis of diagenetically compromised samples (oysters, for example, typically plot higher than coeval belemnites), or whether it is related to stratigraphical error and/or difficulties in intercontinental correlation.

Despite these problems, it is apparent that the Jurassic strontium-isotope curve has a well-defined structure. Hence, if an unknown piece of pristine skeletal carbonate or, better, a number of pieces of pristine skeletal carbonate collected in vertical sequence are analysed, and if the approximate biostratigraphical position is known, comparison with a reference curve may give an unambiguous age determination (e.g. Howarth & McArthur 1997; McArthur *et al.* 2001). Strontium-isotope data from a number of ‘unknowns’ collected in stratigraphical sequence are to be preferred as, should they illustrate a rising or falling trend, this may aid in accurate dating. Furthermore, the scatter in a large dataset gives a better idea of the extent of post-depositional alteration. It is thus vital that diagenetic screening be undertaken to eliminate demonstrably altered samples because, were the original $^{87}\text{Sr}/^{86}\text{Sr}$ value to have been compromised, a spurious age determination would be made. As well as pristine skeletal carbonate, primary calcitic ooids may record original strontium-isotope variations. Examples from the Belluno Trough, Southern Alps, Italy, give Bajocian $^{87}\text{Sr}/^{86}\text{Sr}$ values in accord with the biostratigraphy (Zempolich & Erba 1999).

As is illustrated in Fig. 11, the strontium-isotope curve plunges steeply across the Sinemurian–Pliensbachian interval, potentially allowing correlation and dating of unknown pristine carbonate to within one or two ammonite subzones for this interval (Jones *et al.* 1994c). The steep descent in mid- to late Bajocian time also permits comparable resolution, as does the Late Jurassic rise, but other parts of the curve are either less refined or relatively flat, as in late Toarcian, Aalenian and early Bajocian time, and hence of less use for secure dating. Nevertheless, relatively low values, such as characterize the Pliensbachian–Toarcian boundary, could be diagnostic if derived from a handful of samples. Inflection points of this type are particularly useful in fixing stratigraphical level, even if the isotopic data points are scattered to some degree.

Suggestions for specific values of $^{87}\text{Sr}/^{86}\text{Sr}$ characteristic of the basal Hettangian, basal Sinemurian, basal Pliensbachian and basal Toarcian units have been given by Weedon & Jenkyns (1999). Similar chemostratigraphical definitions of the Sinemurian–Pliensbachian and Aalenian–Bajocian boundaries, based on analysis of belemnites from potential stratotypes, have been put forward by Hesselbo *et al.* (2000b) and McArthur *et al.* (2000b). However, when absolute values are used to define stratigraphical boundaries uncertainties may arise for those workers using different mass spectrometers and different normalization techniques, apart from any problems resulting from unrecognized diagenetic alteration in the material analysed. In essence, it would be difficult to know whether a handful of $^{87}\text{Sr}/^{86}\text{Sr}$ ratios determined on skeletal calcite for a section with incomplete biostratigraphical data were exactly comparable with published

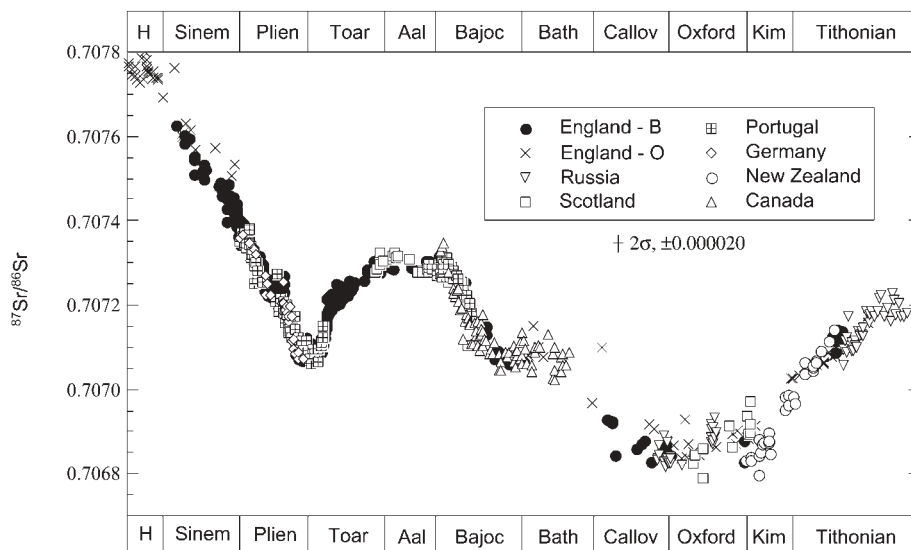


Fig. 11. Strontium-isotope curve for the Jurassic, based on diagenetically screened ($\text{Fe} < 150 \text{ ppm}$) belemnites (B) from England, Scotland, Germany and Portugal, New Zealand, Russia and Canada and non-screened oysters (O) from England. The latter dataset, although not as reliable as the former (note how some values plot high), is necessary to provide detailed coverage of the Callovian–Tithonian interval. Data from Jones *et al.* (1994b, c), Parkinson (1994), Podlaha *et al.* (1998), McArthur *et al.* (2000a) and Gröcke (2001). Significant features are the sharp fall in $^{87}\text{Sr}/^{86}\text{Sr}$ values from Hettangian through Sinemurian and Pliensbachian time; the abrupt rise across the Pliensbachian–Toarcian boundary; the levelling out of values from mid-Toarcian to mid-Bajocian time; the subsequent fall in values to the Callovian–Oxfordian boundary, and the steady rise in $^{87}\text{Sr}/^{86}\text{Sr}$ through late Tithonian time. All samples are normalized to a value of the NBS987 standard of 0.710250 (24×10^{-6} has been added to the published data of Jones *et al.* (1994b, c), which were normalized to a different standard). Conflation of datasets from different faunal provinces, with different biostratigraphic schemes, will introduce some stratigraphical error. Duration of stages is plotted according to the number of subzone units (Fig. 1).

values for materials from better-dated rocks of the same inclusive age elsewhere.

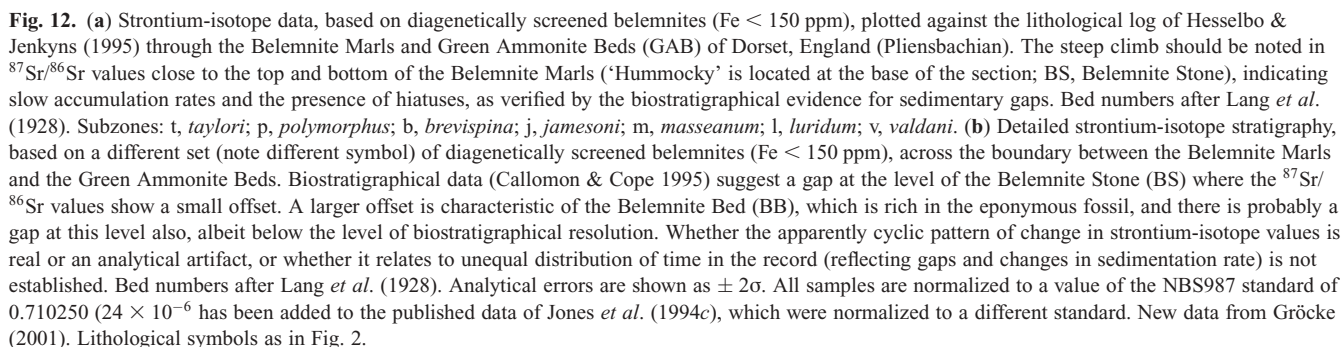
As well as providing a dating tool, strontium-isotope stratigraphy can also offer insights into variations in sedimentary accumulation rates in the stratigraphical record, as exemplified by the Lower Jurassic sequence in Dorset (Belemnite Marls and the Green Ammonite Beds; Fig. 12). There is a biostratigraphically calibrated gap at the base of the thin limestone bed known as the Hummocky, where the two highest subzones of the *ruricostatum* Zone are missing. The limestone itself contains derived ammonites and fragments of concretions, and must have formed under conditions of very slow sedimentary rate (Sellwood 1972; Hesselbo & Jenkyns 1995). In the overlying *taylori* Subzone, the rapid change in Sr-isotope ratios as a function of stratigraphical thickness suggests either a rapid rate of change of sea-water Sr-isotope ratios and/or slow accumulation rate compared with that of the overlying sediments. Given the presence of the hiatus at the base of the Belemnite Marls, the steep decline in Sr-isotope ratios, plotted against stratigraphical thickness, is best interpreted as resulting from relatively slow accumulation rates.

A very similar rapid decline in $^{87}\text{Sr}/^{86}\text{Sr}$ ratios is seen at the top of the Belemnite Marls (Fig. 12). Here there is independent evidence for a decline in the rate of sedimentation: the thickness of the pronounced light–dark bands decreases markedly in this part of the section and the abundance of fossils increases (Lang *et al.* 1928). Assuming an orbital–climatic (i.e. Milankovitch) control on sedimentation of the light–dark couplets (e.g. Weedon & Jenkyns 1990, 1999, who interpreted them as precession cycles), their duration should be effectively constant. Hence accumulation rates of the sedimentary cycles must have slowed, allowing fossils to become relatively more concentrated. Distinct

jumps in $^{87}\text{Sr}/^{86}\text{Sr}$ values (most pronounced across the Belemnite Bed, less so across the Belemnite Stone, Fig. 12) suggest the presence of hiatuses at these horizons. There is biostratigraphical evidence for the latter, in that the upper part of the *luridum* Subzone and the lower *maculatum* Subzone are missing at the base of the Green Ammonite Beds (Callomon & Cope 1995).

Rather more unexpected is the distinct jump, or very steep rise in $^{87}\text{Sr}/^{86}\text{Sr}$ ratios across the *exaratum*–*falciferum* Subzone boundary in the section across the Jet Rock–Bituminous Shales boundary (Mulgrave Shale) in Yorkshire (Figs 5 and 13). This was detected by Jones *et al.* (1994c), who estimated a potential gap, between two samples 1.9 m apart, of c. 2.5 ammonite subzones, based on the average rate of change in $^{87}\text{Sr}/^{86}\text{Sr}$ observed during the late Sinemurian–early Pliensbachian interval (c. 0.000025 per Subzone). Assuming a higher rate of change of $^{87}\text{Sr}/^{86}\text{Sr}$ (c. 0.000050 per Subzone), as characteristic of the mid-*stokesi* to late *apyrenum* interval in Pliensbachian time, would reduce the duration of the hiatus to c. 1.3 Subzone units. Using the sedimentary rates for the *exaratum* Subzone computed by Cope (1998), on the assumption that the sub-millimetre-scale laminae in the Jet Rock were annual, would translate the duration of the gap into the likely range 200–400 ka. More detailed work across this interval by McArthur *et al.* (2000a) also documented the remarkably steep rise in $^{87}\text{Sr}/^{86}\text{Sr}$ values through the upper *exaratum* Subzone and across the boundary into the overlying *falciferum* Subzone. Given the implied unusual length of the *exaratum* Subzone, McArthur *et al.* suggested that it be further divided into the *elegantulum*, *exaratum* and *elegans* Subzones, as is the case in Germany.

This Toarcian shale–mudrock succession is in no way extraordinary, although the *exaratum*–*falciferum* boundary itself is characterized by a group of carbonate concretions (the Mill-



large concretions requires maintenance in the growth-promoting environment, most readily achieved during a drastic slowing or pause in sedimentation. Taken together, these phenomena suggest the presence of extremely condensed strata or a major hiatus at the *exaratum-falciferum* Subzone boundary, for which there is no biostratigraphical evidence.

These examples show the use of strontium-isotope stratigraphy as an indicator of condensed sections and gaps in the

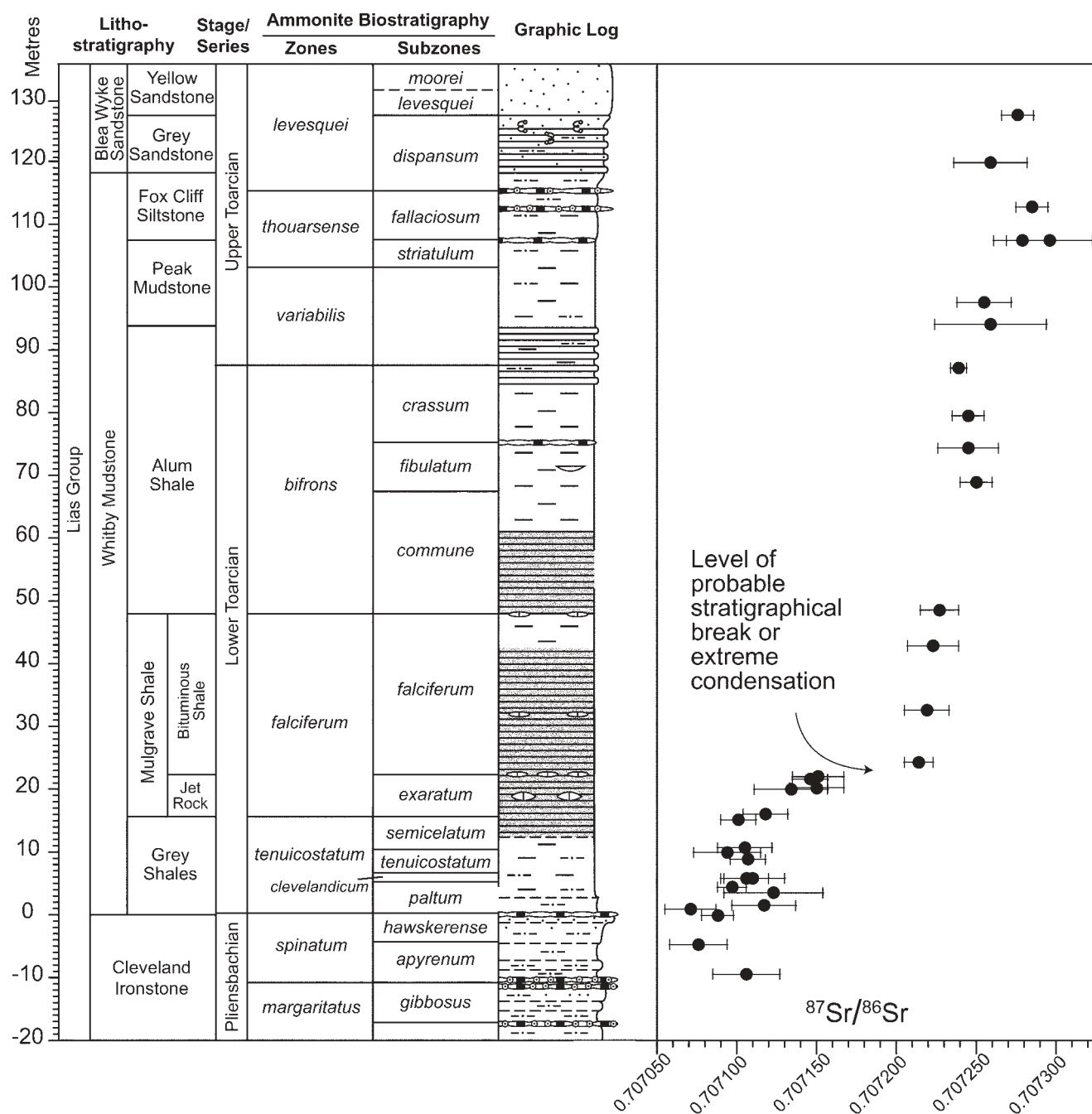


Fig. 13. Strontium-isotope data, based on diagenetically screened belemnites ($\text{Fe} < 150 \text{ ppm}$) plotted against the lithological log of Hesselbo & Jenkyns (1995) and the description of Howarth (1962) through the Jet Rock (Toarcian) of Yorkshire. Stratigraphically lower sample set (19 samples) derives from the section at Hawsker Bottoms; the stratigraphically higher dataset (14 samples) comes from Ravenscar (sections described by Howarth 1962). The abrupt jump should be noted in $^{87}\text{Sr}/^{86}\text{Sr}$ values at the *exaratum*–*falciferum* Subzone boundary, indicative of a stratigraphical gap at this level, for which there is no documented palaeontological evidence. The same feature is illustrated in the data of McArthur *et al.* (2000a). The relative steepness of the curve in the *exaratum* Subzone also indicates that this part of the section is probably condensed and/or contains a number of gaps (Fig. 5). All samples are normalized to a value of the NBS987 standard of 0.710250 (24×10^{-6} has been added to the published data of Jones *et al.* (1994c), which were normalized to a different standard). Analytical errors are shown as $\pm 2\sigma$. Lithological symbols as in Fig. 2.

record, including cases where such hiatuses are below the level of biostratigraphical resolution, and as a monitor of gross changes in sedimentary rate. As far as the controls on the strontium-isotope curve are concerned, the most important variable during Jurassic time is thought to be changing rates of sea-floor spreading and accompanying hydrothermal activity

(Jones *et al.* 1994c). Possible relationships between the Pliensbachian–Toarcian shift to lower and subsequent higher $^{87}\text{Sr}/^{86}\text{Sr}$ values and the early Toarcian Oceanic Anoxic Event, in the context of enhanced sea-floor spreading, subduction and hydrothermal activity, were explored by Jones & Jenkyns (2001).

Neodymium isotopes

Because ^{147}Sm decays to ^{143}Nd (by α -emission), the neodymium-isotope composition of a rock (its $^{143}\text{Nd}/^{144}\text{Nd}$ ratio) is a function of its initial $^{143}\text{Nd}/^{144}\text{Nd}$ ratio, its $^{147}\text{Sm}/^{144}\text{Nd}$ ratio and its age. Fractionation during early separation of the mantle and continental crust has resulted in the former having a higher $^{147}\text{Sm}/^{144}\text{Nd}$ ratio and the latter having a lower $^{147}\text{Sm}/^{144}\text{Nd}$ ratio relative to the whole-Earth average. As a result, rocks recently extracted directly from the mantle (oceanic basalts, island-arc basalts, ocean-island basalts) have the highest (most radiogenic) $^{143}\text{Nd}/^{144}\text{Nd}$ ratios. Ancient continental crust long ago inherited low $^{147}\text{Sm}/^{144}\text{Nd}$ ratios and has the lowest (least radiogenic) $^{143}\text{Nd}/^{144}\text{Nd}$ values. This situation is the opposite of the rubidium/strontium system, in which the radioactive parent (Rb) is depleted in the mantle and concentrated in the continents, which consequently have the highest $^{87}\text{Sr}/^{86}\text{Sr}$ ratios.

Neodymium is highly insoluble in sea water and has an oceanic residence time that is approximately the same as the mixing time of the oceans (10^2 – 10^3 years). As a result, the neodymium-isotope composition of sea water varies both between and within different parts of the world ocean (Piegras *et al.* 1979). The main source of neodymium to the oceans appears to be rivers or river-borne particles (Piegras & Wasserburg 1980; Goldstein & Jacobsen 1987); aeolian sources appear to be relatively unimportant (Jones *et al.* 1994a). Hydrothermal vents from ocean ridges do not at present contribute significant neodymium to sea water, because of rapid scavenging by iron oxyhydroxide particles (Halliday *et al.* 1992). As the overall input to the world oceans is from continental sources, oceanic $^{143}\text{Nd}/^{144}\text{Nd}$ ratios are today relatively non-radiogenic. The residence time of neodymium is long enough that deep water masses, at least, retain their isotopic identity over considerable distances. Neodymium in North Atlantic Deep Water is little modified as it flows from its source toward the Equator (Piegras & Wasserburg 1987), and its imprint is still clearly seen south of 30°S (Jeandel 1993). Similarly, deep-water neodymium originating in the Southern Ocean is clearly seen at several levels in the Atlantic (Piegras & Wasserburg 1987), throughout the Indian Ocean (Bertram & Elderfield 1993) and across large areas of the South Pacific (Aplin *et al.* 1986). Thus, in these cases, the neodymium-isotope composition of the deep ocean does not reflect local or even regional fluvial inputs, but rather fluvial inputs to the source areas of North Atlantic Deep Water or the mixing of Atlantic and Pacific waters in the circum-Antarctic flow of the Southern Ocean. Only the sluggish deep waters of the North Pacific apparently reflect regional fluvial inputs from young continental crustal sources (Albarède & Goldstein 1992; Piegras & Jacobsen 1988). The upper few hundred metres of most oceans are commonly isotopically distinct from deeper waters, but too few data exist to assess the extent to which these differences reflect local fluvial inputs and surface-current transport. Cenozoic neodymium-isotope records show smooth, regionally reproducible variations of palaeoceanographical significance (Burton *et al.* 1999; M. Frank *et al.* 1999).

Various materials have been analysed to give Jurassic neodymium-isotope data, and all probably reflect bottom-water chemistry. These materials include skeletal calcite, fish teeth and sedimentary phosphate (carbonate fluorapatite), glauconite, and hydrothermal manganese deposits (Chyi *et al.* 1984; Grandjean *et al.* 1987; Fischer & Gygi 1989; Stille *et al.* 1989, 1996; Stille & Fischer 1990). Many of these phases contain considerably more neodymium than their recent counterparts, implying that most neodymium was added during early and/or late diagenesis.

In the case of fish teeth, this process apparently takes place post-mortally within a few tens of thousands of years (Toyoda & Tokonami 1990). As such, the neodymium-isotope ratios of fish teeth appear to offer a reliable index of bottom water neodymium-isotopic variations (Shaw & Wasserburg 1985; Martin & Haley 2000).

A Jurassic sea-water neodymium-isotope curve is likely to have at least regional significance. At deep-ocean sites, evolving sea-water neodymium isotopes could reflect the geochemical evolution of fluvial inputs to the source area(s) of the water mass in question and/or changes in the source, depth, or relative flux of ambient currents. Most sample sites for the Jurassic period will derive from ancient shelf environments, for which there are few corresponding modern data. Waters flowing across such Jurassic shelves are likely to obtain their neodymium from deep waters impinging on the shelf or from regional fluvial inputs to the surface ocean. An interesting possibility is that, during times of development of widespread oxygen-depleted deep waters such as characterized the early Toarcian Oceanic Anoxic Event, hydrothermal inputs of neodymium would not have been fixed in iron oxyhydroxides because such phases would not have been stable. In such circumstances ocean ridges might have changed the geochemistry of the world oceans by adding large fluxes of radiogenic neodymium.

Given the abundance of fish teeth and scales in Jurassic marine sediments, there is clearly potential for using these fossils for generating high-resolution neodymium-isotope curves from a number of regions. Sedimentary phosphates and glauconite are typically associated with condensed sequences and hiatuses, with consequent loss of stratigraphical resolution; Jurassic hydrothermal manganese deposits are commonly intercalated between radiolarian cherts that are difficult to date accurately. Belemnites, as in the case of strontium-isotope stratigraphy, may be of use, as long as the effects of diagenesis can be demonstrated to be of no consequence. At present, there are no high-resolution neodymium-isotope curves for the Jurassic period, although data are more plentiful for Cretaceous and Tertiary time (Stille *et al.* 1996).

Osmium isotopes

The crust of the Earth has a very high rhenium/osmium ratio compared with that of the mantle or meteoritic material. Because of the decay, by β -emission, of ^{187}Re to ^{187}Os , the average $^{187}\text{Os}/^{188}\text{Os}$ ratio of the continents is an order of magnitude greater than that of the mantle or meteoritic dust. Hence, similarly to the $^{87}\text{Sr}/^{86}\text{Sr}$ curve, stratigraphical variation in osmium-isotope ratios is controlled by the changing balance of fluxes from continental weathering and oceanic hydrothermal activity, as well as by dissolution of meteoritic material (Pegram *et al.* 1992; Ravizza 1993; Peucker-Ehrenbrink *et al.* 1995; Peucker-Ehrenbrink & Ravizza 2000). Continental fluxes are dominated by relatively radiogenic osmium; hydrothermal fluids reflect relatively unradiogenic mantle sources. However, because the residence time of osmium is some two orders of magnitude less than that of strontium, this isotopic tracer will, unlike $^{87}\text{Sr}/^{86}\text{Sr}$, potentially record changes in sea-water composition operating on time scales of tens of thousands of years. Also, although modern oceans are relatively homogeneous with respect to osmium isotopes, this may not necessarily have been the case for Mesozoic oceans, if they were characterized by relatively slow mixing times.

Osmium-isotope ratios have potential stratigraphical use in the Jurassic interval, as demonstrated by the work of Cohen *et al.*

(1999) and Cohen & Coe (2002), who analysed a number of samples of immature organic-rich mudrocks from Britain and found that they recorded primary sea-water signatures. Osmium levels in these rocks are much higher than general crustal abundances. The analysed material derives from the Blue Lias, the Shales-with-Beef, the Black Ven Marls (Hettangian–Sinemurian), the Jet Rock (Toarcian) and the Kimmeridge Clay (Kimmeridgian–Tithonian). Available data illustrate falling values of $^{187}\text{Os}/^{188}\text{Os}$ across the Triassic–Jurassic boundary into Hettangian time followed by a rise to more radiogenic values in Toarcian time; Kimmeridgian values are lower than Toarcian values. The current state of definition of the Jurassic osmium-isotope curve does not allow straightforward correlation with that of $^{87}\text{Sr}/^{86}\text{Sr}$. The drop in $^{187}\text{Os}/^{188}\text{Os}$ ratios across the Triassic–Jurassic boundary was interpreted by Cohen & Coe (2002) as related to influx of unradiogenic osmium from weathering of fresh basalts belonging to the Central Atlantic Magmatic Province.

A particularly powerful aspect of this technique is that the same organic-rich samples yield absolute ages based on the decay of ^{187}Rh to ^{187}Os , allowing direct chronometric calibration of the osmium-isotope curve (Ravizza & Turekian 1989; Cohen *et al.* 1999). Useful osmium-isotope data may in future be obtainable from Jurassic metal-rich species such as manganese nodules, crusts and pisoliths in the Tethyan region (Jenkyns 1970a, b; Drittenbass 1979; Prescott 1988; Cronan *et al.* 1991) where these are dated to zonal level, from ferruginous concretions, such as the Bajocian ‘Snuff Boxes’ of Dorset and Normandy (Gatrall *et al.* 1972), and possibly oolitic ironstones. With the addition of many more secure data points, the osmium-isotope curve will become an increasingly useful chemostratigraphical index for the Jurassic.

Conclusions

To date, Jurassic chemostratigraphy has been predominantly a European science. Nevertheless, it has considerable promise for dating and correlation on a trans-continental scale between different faunal provinces. Black-shale events can be demonstrated to be synchronous across parts of Europe, and beyond, in the case of the Toarcian interval. Most powerful in terms of dating and correlation is a combination of strontium- and carbon-isotope stratigraphy for those parts of the Jurassic sequence characterized by steep Sr-isotope profiles and/or distinctive carbon-isotope excursions. These two parameters, coupled with TOC values, can locally give stratigraphical resolution better than that achieved by ammonites. Carbon-isotope stratigraphy in carbonate and organic matter has potential not only in marine sediments but also in lacustrine deposits containing calcite and in shallow-marine, lacustrine and non-marine sediments containing fossil wood. Correlation between calccrete- and wood-bearing continental red beds and deep-marine carbonates may be possible in future for certain parts of the Jurassic record. Osmium-isotope stratigraphy, based on analyses of Jurassic organic-rich mudrocks, shows considerable promise. Sulphur-isotope stratigraphy on carbonate sediments awaits further developments. Nitrogen-isotope stratigraphy, neodymium-isotope stratigraphy, manganese, magnesium and strontium stratigraphy may also be valuable in future, at least on a local scale.

Work by Jenkyns and Hesselbo was largely sponsored by an NERC-Industrial Consortium (Rapid Global Geological Events Project). While at Oxford, Jones was supported by the Rhodes Scholarship Trust, Gröcke by ESSO and Parkinson by BP. We were aided by J. Arden, J. Cartlidge,

D. Cummins, R. Goodwin, P. Taylor, S. Wyatt and M. Whitehouse in the Oxford Isotope Laboratory. Material from the Mochras Borehole was made available courtesy of the British Geological Survey. We are grateful to A. Cohen, J. Cope, J. Hudson and J. Veizer for their reviews of this paper, and to H. Morgans-Bell for her help with Fig. 6. We gratefully acknowledge provision of samples by Anthony Challinor, Angela Coe, Russell Hall, Giselle Jakobs, Alastair Ruffell and Paul Smith.

References

- ABBINK, O., TARGARONA, J., BRINKHUIS, H. & VISSCHER, H. 2001. Late Jurassic to earliest Cretaceous palaeoclimatic evolution of the southern North Sea. *Global and Planetary Change*, **30**, 231–256.
- ALBARÈDE, F. & GOLDSTEIN, S.L. 1992. World map of Nd isotopes in sea-floor ferromanganese deposits. *Geology*, **20**, 761–763.
- ALTABET, M.A. & FRANCOIS, R. 1994. Sedimentary nitrogen isotopic ratio as a recorder for surface ocean nitrate utilization. *Global Biogeochemical Cycles*, **8**, 103–116.
- ALTABET, M.A., FRANCOIS, R., MURRAY, D.W. & PRELL, W.R. 1995. Climate-related variations in denitrification in the Arabian Sea from sediment $^{15}\text{N}/^{14}\text{N}$ ratios. *Nature*, **373**, 506–509.
- ANDERSON, T.F., POPP, B.N., WILLIAMS, A.C., HO, L.-Z. & HUDSON, J.D. 1994. The stable isotope records of fossils from the Peterborough Member, Oxford Clay Formation (Jurassic), UK: palaeoenvironmental implications. *Journal of the Geological Society, London*, **151**, 125–138.
- APLIN, A., MICHARD, A. & ALBARÈDE, F. 1986. $^{143}\text{Nd}/^{144}\text{Nd}$ in Pacific ferromanganese encrustations and nodules. *Earth and Planetary Science Letters*, **81**, 7–14.
- ATROPS, F., GYGI, R., MATYJA, B.A. & WIERZBOWSKI, A. 1993. The *Amoeboceras* faunas in the Middle Oxfordian–lowermost Kimmeridgian, Submediterranean succession, and their correlation value. *Acta Geologica Polonica*, **43**, 213–227.
- BAILEY, T.R., MCARTHUR, J.M., PRINCE, H. & THIRLWALL, M.F. 2000. Dissolution methods for strontium isotope stratigraphy: whole rock analysis. *Chemical Geology*, **167**, 313–319.
- BARSKOV, I.S. & KIYASHKO, S.I. 2000. Thermal regime variations in the Jurassic marine basin of the East European Platform at the Callovian/Oxfordian boundary: evidence from stable isotopes in belemnite rostra. *Doklady Earth Sciences*, **372**, 643–645.
- BARTOLINI, A. & CECCA, F. 1999. 20 My hiatus in the Jurassic of Umbria–Marche Apennines (Italy): carbonate crisis due to eutrophication. *Comptes Rendus de l'Académie des Sciences, Paris, Sciences de la Terre et des Planètes*, **329**, 587–595.
- BARTOLINI, A., BAUMGARTNER, P.O. & GUEX, J. 1999. Middle and Late Jurassic radiolarian palaeoecology versus carbon-isotope stratigraphy. *Palaeogeography, Palaeoclimatology, Palaeoecology*, **145**, 43–60.
- BARTOLINI, A., BAUMGARTNER, P.O. & HUNZIGER, J. 1996. Middle and Upper Jurassic carbon stable-isotope stratigraphy and radiolarite sedimentation of the Umbria–Marche Basin (Central Italy). *Eclogae Geologicae Helvetiae*, **98**, 811–844.
- BAUDIN, F. & LACHKAR, G. 1990. Géochimie organique et palynologie du Lias supérieur en zone ionienne (Grèce). Exemple d'une sédimentation anoxique conservée dans une paléo-marge en distension. *Bulletin de la Société Géologique de France, Série 8*, **6**, 123–132.
- BAUDIN, F., HERBIN, J.-P., BASSOULET, J.-P., DERCOURT, J., LACHKAR, G., MANIVIT, H. & RENARD, M. 1990. Distribution of organic matter during the Toarcian in the Mediterranean and Middle East. In: HUC, A.Y. (ed.) *Deposition of Organic Facies*. American Association of Petroleum Geologists Studies in Geology, **30**, 73–91.
- BEIN, A. & BINSTOCK, R. 1985. Depositional environments and source rock potential of the Jurassic Kidod Shales, Israel. *Journal of Petroleum Geology*, **8**, 187–198.
- BELLANCA, A., MASETTI, D., NERI, R. & VENEZIA, F. 1999. Geochemical and sedimentological evidence of productivity cycles recorded in Toarcian black shales from the Belluno Basin, Southern Alps, northern Italy. *Journal of Sedimentary Research*, **69B**, 466–476.
- BERGER, W.H. & VINCENT, E. 1986. Deep-sea carbonates: reading the carbon-isotope signal. *Geologische Rundschau*, **75**, 249–269.
- BERLIN, T.S., NAYDIN, D.P., SAKS, V.N., TEIS, R.V. & KHABAKOV, A.V. 1967. Jurassic and Cretaceous climate in northern USSR, from paleotemperature determinations. *International Geology Review*, **9**, 1080–1092.
- BERNER, R.A. 1975. The role of magnesium in the crystal growth of calcite and aragonite from sea water. *Geochimica et Cosmochimica Acta*, **39**, 489–504.
- BERNOULLI, D. & JENKYN, H.C. 1974. Alpine, Mediterranean and Central Atlantic Mesozoic Facies in relation to the early evolution of the Tethys. In: DOTT, R.H. & SHAVER, R.H. (eds) *Modern and Ancient Geosynclinal Sedimentation*. Special Publication of the Society of Economic Paleontologists and Miner-

- alogists, **19**, 129–160.
- BERTRAM, C.J. & ELDERFIELD, H. 1993. The geochemical balance of the rare earth elements and neodymium isotopes in the oceans. *Geochimica et Cosmochimica Acta*, **57**, 1957–1986.
- BILL, M., BAUMGARTNER, P.O., HUNZIKER, J.C. & SHARP, Z.D. 1995. Carbon isotope stratigraphy of the Liesberg Beds Member (Oxfordian, Swiss Jura). *Eclogae Geologicae Helveticae*, **88**, 135–155.
- BOMBARDIERE, L. & GORIN, G.E. 2000. Stratigraphical and lateral distribution of sedimentary organic matter in Upper Jurassic carbonates of SE France. *Sedimentary Geology*, **132**, 177–203.
- BUCEFALO PALLIANI, R. & MATTIOLI, E. 1994. Enrichment in organic matter within the Early Toarcian Marne di Monte Serrone Formation: a synchronous event in the Umbria–Marche Basin (Central Italy). *Palaeopelagos*, **4**, 129–140.
- BURDETT, J.K., ARTHUR, M.A. & RICHARDSON, M. 1989. A Neogene seawater sulfur isotope curve from calcareous pelagic microfossils. *Earth and Planetary Science Letters*, **94**, 189–198.
- BURKE, W.H., DENISON, R.E., HETHERINGTON, E.A., KOEPNICK, R.B., NELSON, H.F. & OTTO, J.B. 1982. Variation of seawater $^{87}\text{Sr}/^{86}\text{Sr}$ throughout Phanerozoic time. *Geology*, **10**, 515–519.
- BURTON, K.W., LEE, D.C., CHRISTENSEN, J.N., HALLIDAY, A.N. & HEIN, J.R. 1999. Actual timing of neodymium isotopic variations recorded by Fe–Mn crusts in the western North Atlantic. *Earth and Planetary Science Letters*, **171**, 149–156.
- CALLOMON, J.H. & COPE, J.C.W. 1995. The Jurassic Geology of Dorset. In: TAYLOR, P.D. (ed.) *Field Geology of the British Jurassic*. Geological Society, London, 51–103.
- CARRIGAN, W.J., COLE, G.A., COLLING, E.L. & JONES, P.J. 1995. Geochemistry of the Upper Jurassic Tuwaq Mountain and Hanifa Formation petroleum source rocks of eastern Saudi Arabia. In: KATZ, B.J. (ed.) *Petroleum Source Rocks*. Springer, Berlin, 67–87.
- CECCA, F., SAVARY, B., BARTOLINI, A., REMANE, J. & CORDEY, F. 2001. The Middle Jurassic–Lower Cretaceous Rosso Ammonitico succession of Monte Inci (Trapanese domain, eastern Sicily): sedimentology, biostratigraphy and isotope stratigraphy. *Bulletin de la Société Géologique de France*, **172**, 647–660.
- CHAVE, K.E. 1954. Aspects of the biogeochemistry of magnesium, 1. Calcareous marine organisms. *Journal of Geology*, **62**, 266–283.
- CHYL, M.S., CREAR, D., CARLSON, R.W. & STALLARD, R.F. 1984. Hydrothermal Mn-deposits of the Franciscan Assemblage: II. Isotope and trace element geochemistry and implications for hydrothermal convection at spreading centers. *Earth and Planetary Science Letters*, **71**, 31–45.
- CLARKE, L.J. & JENKYN, H.C. 1999. New oxygen-isotope evidence for long-term Cretaceous climatic change in the Southern Hemisphere. *Geology*, **27**, 699–702.
- COHEN, A.S. & COE, A.L. 2002. New geochemical evidence for the onset of volcanism in the Central Atlantic magmatic province and environmental change at the Triassic–Jurassic boundary. *Geology*, **30**, 267–270.
- COHEN, A.S., COE, A.L., BARTLETT, J.M. & HAWKESWORTH, C.J. 1999. Precise Re–Os ages of organic-rich mudrocks and the Os isotope composition of Jurassic seawater. *Earth and Planetary Science Letters*, **167**, 159–173.
- COPE, J.C.W. 1967. The palaeontology and stratigraphy of the lower part of the Upper Kimmeridge Clay of Dorset. *Bulletin of the British Museum (Natural History)*, *Geology Series*, **15**, 1–79.
- COPE, J.C.W. 1974. Upper Kimmeridgian ammonites of the Wash area and a subzonal scheme for the lower part of the Upper Kimmeridgian. *Bulletin of the Geological Survey of Great Britain*, **47**, 29–37.
- COPE, J.C.W. 1998. Discussion on estimates of the amount and rate of sea-level change across the Rhaetian–Hettangian and Pliensbachian–Toarcian boundaries (latest Triassic to early Jurassic); reply by Hallam, A. *Journal of the Geological Society, London*, **155**, 421–422.
- COPE, J.C.W., DUFF, K.L., PARSONS, C.F., TORRENS, H.S., WIMBLEDON, W.A. & WRIGHT, J.K. 1980a. *A Correlation of Jurassic Rocks in the British Isles. Part One: Introduction and Lower Jurassic*. Special Report of the Geological Society, London, **14**.
- COPE, J.C.W., GETTY, T.A., HOWARTH, M.K., MORTON, N. & TORRENS, H.S. 1980b. *A Correlation of Jurassic Rocks in the British Isles. Part Two: Middle and Upper Jurassic*. Special Report of the Geological Society, London, **15**.
- CORBIN, J.-C. 1994. *Evolution géochimique du jurassique du sud-est de la France: influence des variations du niveau marin et de la tectonique*. Thesis, Université de Paris VI.
- CORBIN, J.-C., PERSON, A., IATZOURA, A., FERRÉ, B. & RENARD, M. 2000. Manganese in pelagic carbonates: indication of major tectonic events during the geodynamic evolution of a passive continental margin (the Jurassic European margin of the Tethys–Ligurian Sea). *Palaeogeography, Palaeoclimatology, Palaeoecology*, **156**, 123–138.
- COX, B.M. & GALLOIS, R.W. 1981. The stratigraphy of the Kimmeridge Clay of the Dorset type area and its correlation with some other Kimmeridgian sequences. *Report of the Institute of Geological Sciences*, **80/4**, 1–44.
- CRONAN, D.S., GALÁCZ, A., MINDSZENTY, A., MOORBY, A. & POLGARI, M. 1991. Tethyan ferromanganese oxide deposits from Jurassic rocks in Hungary. *Journal of the Geological Society, London*, **148**, 655–668.
- DANELIAN, T. & BAUDIN, F. 1990. Découverte d'un horizon carbonaté, riche en matière organique, au sommet des radiolarites d'Épire (zone ionienne, Grèce): le Membre de Paliambela. *Comptes Rendus de l'Académie des Sciences, Paris, Série II*, **311**, 421–428.
- DE GRACIANSKY, P.-C., DARDEAU, G., BODEUR, Y. & 5 OTHERS 1998. Les Terres Noires du Sud-Est de la France (Jurassique moyen et supérieur): interprétation en termes de stratigraphie séquentielle. *Bulletin du Centre de Recherches Elf Exploration–Production*, **22**, 35–66.
- DEMAISON, G. & MOORE, G.T. 1980. Anoxic environments and oil source bed genesis. *AAPG Bulletin*, **64**, 1179–1209.
- DE RAFELIS, M., EMMANUEL, L., RENARD, M., ATROPS, F. & JAN DU CHENE, R. 2001. Geochemical characterization (MnO content) of third order eustatic sequences in Upper Jurassic pelagic carbonates of the Vocontian Trough (SE France). *Eclogae Geologicae Helveticae*, **94**, 145–152.
- DE WEVER, P. & BAUDIN, R. 1996. Palaeogeography of radiolarite and organic-rich deposits in Mesozoic Tethys. *Geologische Rundschau*, **85**, 310–326.
- DRITTENBASS, W. 1979. Sedimentologie und Geochemie von Eisen–Mangan führenden-Knollen und Krusten im Jura der Trento-Zone (östliche Südalpen, Norditalien). *Eclogae Geologicae Helveticae*, **72**, 313–345.
- DROMART, G., CRUMIÈRE, J.-P., ELM, S. & ESPITALIÉ, J. 1989. Géodynamique et potentialités pétrolières d'une marge de bassin: le Jurassique de la bordure ardéchoise (France Sud-Est). *Comptes Rendus de l'Académie des Sciences, Paris, Série II*, **309**, 1495–1502.
- DUARTE, L.V. 1998. Clay minerals and geochemical evolution in Toarcian–Lower Aalenian of the Lusitanian Basin (Portugal). *Cuadernos de Geología Ibérica*, **24**, 69–98.
- DULAI, A., SUBA, Z. & SZARKA, S. 1992. Toarcian (Lower Jurassic) organic-rich black shale in the Réka Valley (Mecsek Hills, Hungary). *Földani Közlemény*, **122**, 67–87.
- DYVVIK, H. 1985. Jurassic and Cretaceous black shales of the Janusfjellet Formation, Svalbard, Norway. *Sedimentary Geology*, **41**, 235–248.
- EBL, O., VETŐ, I., LOBITZER, H., SAJGÓ, C., DEMÉNY, A. & HETÉNYI, M. 1998. Primary productivity and early diagenesis in the Toarcian Tethys on the example of the Mn-rich black shales of the Sachrang Formation, Northern Calcareous Alps. *Organic Geochemistry*, **29**, 1635–1647.
- EKART, D.D., CERLING, T.E., MONTAÑEZ, I.P. & TABOR, N.J. 1990. A 400 million year carbon isotope record of pedogenic carbonate: implications for paleoatmospheric carbon dioxide. *American Journal of Science*, **299**, 805–827.
- ELDERFIELD, H. 1986. Strontium isotope stratigraphy. *Palaeogeography, Palaeoclimatology, Palaeoecology*, **57**, 71–90.
- ELMI, S., GOY, A., MOUTERDE, P., RIVAS, P. & ROCHA, R. 1989. Correlaciones biostratigráficas en el Toarciense de la Península Ibérica. *Cuadernos de Geología Ibérica*, **13**, 265–277.
- ESPITALIÉ, J., MARQUIS, F. & SAGE, L. 1987. Organic geochemistry of the Paris Basin. In: BROOKS, J. & GLENNIE, K. (eds) *Petroleum Geology of North West Europe*. Geological Society, London, **1**, 71–86.
- FARQUHARSON, G.W. 1983. The Nordenskjöld Formation on the northern Antarctic peninsula: an Upper Jurassic radiolarian mudstone and tuff sequence. *British Antarctic Survey Bulletin*, **60**, 1–22.
- FAURE, G., ASSERETO, R. & TREMBA, E.L. 1978. Strontium isotope composition of marine carbonates of Middle Triassic to Early Jurassic age, Lombardic Alps, Italy. *Sedimentology*, **25**, 523–543.
- FISCHER, H. & GYGI, R. 1989. Numerical and biochronological time scales correlated at the ammonite subzone level; K–Ar, Rb–Sr ages, and Sr, Nd, and Pb sea-water isotopes in an Oxfordian (Late Jurassic) succession of northern Switzerland. *Geological Society of America Bulletin*, **101**, 1584–1597.
- FISHER, I.S.T.J. & HUDSON, J.D. 1987. Pyrite formation in Jurassic shales of contrasting biofacies. In: BROOKS, J. & FLEET, A.J. (eds) *Marine Petroleum Source Rocks*. Geological Society, London, Special Publications, **26**, 69–78.
- FLEET, A.J., CLAYTON, C.J., JENKYN, H.C. & PARKINSON, D.N. 1987. Liassic source-rock deposition in western Europe. In: BROOKS, J. & GLENNIE, K.W. (eds) *Petroleum Geology of North West Europe*. Graham and Trotman, London, **1**, 59–70.
- FOWLER, M.G. & MCALPINE, K.D. 1995. The Egret Member, a prolific Kimmeridgian source rock from offshore Eastern Canada. In: KATZ, B.J. (ed.) *Petroleum Source Rocks*. Springer, Berlin, 111–130.
- FRANK, M., O'NIONS, R.K., HEIN, J.R. & BANAKAR, V.K. 1999. 60 Myr records of major elements and Pb–Nd isotopes from hydrogenous ferromanganese crusts: reconstruction of seawater paleochemistry. *Geochimica et Cosmochimica Acta*, **63**, 1689–1708.
- FRANK, T.D., ARTHUR, M.A. & DEAN, W.E. 1999. Diagenesis of Lower Cretaceous pelagic carbonates, North Atlantic: paleoceanographic signals obscured.

- Journal of Foraminiferal Research*, **29**, 340–351.
- FRITZ, P. 1965. O^{18}/O^{16} -Isotopenanalysen und Paleotemperaturbestimmungen an Belemniten aus dem schwäb. Jura. *Geologische Rundschau*, **54**, 261–269.
- GALLOIS, R.W. 1978. A pilot study of oil shale occurrences in the Kimmeridge Clay. *Report of the Institute of Geological Sciences*, **78/13**, 1–26.
- GALLOIS, R.W. & COX, B.M. 1974. Stratigraphy of the Upper Kimmeridge Clay of the Wash area. *Bulletin of the Geological Survey of Great Britain*, **47**, 1–28.
- GANESHKAM, R.S., PEDERSEN, T.F., CALVERT, S.E., MCNEILL, G.W. & FONTUGNE, M.R. 2000. Glacial–interglacial variability in denitrification in the world's oceans: causes and consequences. *Paleoceanography*, **15**, 361–376.
- GATTRALL, M., JENKYN, H.C. & PARSONS, C.F. 1972. Limonitic concretions from the European Jurassic with particular reference to the 'Snuff-Boxes' of Southern England. *Sedimentology*, **18**, 79–103.
- GOLDSTEIN, S.J. & JACOBSEN, S.B. 1987. The Nd and Sr isotopic systematics of river-water dissolved material: implications for the sources of Nd and Sr in seawater. *Chemical Geology*, **66**, 245–272.
- GRAHAM, D.W., BENDER, M.L., WILLIAMS, D.F. & KEIGWIN, L.D. JR 1982. Strontium–calcium ratios in Cenozoic planktonic foraminifera. *Geochimica et Cosmochimica Acta*, **46**, 1281–1292.
- GRANDJEAN, P., CAPPETTA, H., MICHARD, A. & ALBARÈDE, F. 1987. The assessment of REE patterns and $^{143}\text{Nd}/^{144}\text{Nd}$ ratios in fish remains. *Earth and Planetary Science Letters*, **84**, 181–196.
- GRÖCKE, D. 2001. *Isotope stratigraphy and ocean–atmosphere interactions in the Jurassic and Early Cretaceous*. D.Phil. thesis, University of Oxford.
- GRÖCKE, D., HESSELBO, S.P. & JENKYN, H.C. 1999. Carbon-isotope composition of Lower Cretaceous fossil wood: ocean–atmosphere chemistry and relation to sea-level change. *Geology*, **27**, 155–158.
- GRUSZCZYŃSKI, M. 1998. Chemistry of Jurassic seas and its bearing on the existing organic life. *Acta Geologica Polonica*, **48**, 1–29.
- GUEX, J. 1973. Aperçu biostratigraphique sur le Toarcien inférieur du Moyen-Atlas marocain et discussion sur la zonation de ce sous-étage dans les séries méditerranéennes. *Eclogae Geologicae Helvetiae*, **66**, 493–523.
- HALLAM, A. 1960. A sedimentary and faunal study of the Blue Lias of Dorset and Glamorgan. *Philosophical Transactions of the Royal Society, London*, **B243**, 1–44.
- HALLAM, A. 1981. A revised sea-level curve for the Early Jurassic. *Journal of the Geological Society, London*, **138**, 735–743.
- HALLAM, A. 1987. Mesozoic marine organic-rich shales. In: BROOKS, J. & FLEET, A.J. (eds) *Marine Petroleum Source Rocks*. Geological Society, London, Special Publications, **26**, 251–261.
- HALLAM, A. 1995. Oxygen-restricted facies of the basal Jurassic of north west Europe. *Historical Biology*, **10**, 247–257.
- HALLIDAY, A.N., DAVIDSON, J.P., HOLDEN, P., OWEN, R.M. & OLIVAREZ, A.M. 1992. Metalliferous sediments and the scavenging residence time of Nd near hydrothermal vents. *Geophysical Research Letters*, **19**, 761–764.
- HANTZPERGUE, P., BAUDIN, F., MITTA, A., OLFERIEV, A. & ZAKHAROV, V. 1998. The Upper Jurassic of the Volga Basin: ammonite biostratigraphy and occurrence of organic-carbon rich facies. Correlations between boreal–subboreal and submediterranean provinces. In: CRASQUIN-SOLEAU, S. & BARRIER, É. (eds) *Péri-Tethys Memoir 4: Epicratonic Basins of Peri-Tethyan Platforms*. Mémoires du Muséum National d'Histoire Naturelle, **179**, 9–33.
- HASEGAWA, T. 1997. Cenomanian–Turonian carbon isotope events recorded in terrestrial organic matter from northern Japan. *Palaeogeography, Palaeoclimatology, Palaeoecology*, **130**, 251–273.
- HERBIN, J.P. & GEYSSANT, J.R. 1993. 'Ceintures organiques' au Kimmeridgien/Tithonien en Angleterre (Yorkshire, Dorset) et en France (Boulonnais). *Comptes Rendus de l'Académie des Sciences, Paris, Série II*, **317**, 1309–1316.
- HERBIN, J.P., FERNANDEZ-MARTINEZ, J.L., GEYSSANT, J.R. & 5 OTHERS 1995. Sequence stratigraphy of source rocks applied to the study of the Kimmeridgian/Tithonian in the north-west European shelf (Dorset/UK, Yorkshire/UK and Boulonnais/France). *Marine and Petroleum Geology*, **12**, 177–194.
- HERBIN, J.P., MÜLLER, C., GEYSSANT, J.R., MÉLIÈRES, F., PENN, I.E. & YORKIM GROUP 1993. Variation of the distribution of organic matter within a transgressive system tract: Kimmeridge Clay (Jurassic), England. In: KATZ, B.J. & PRATT, L.M. (eds) *Source Rocks in a Sequence Stratigraphic Framework*. American Association of Petroleum Geologists Studies in Geology, **37**, 67–100.
- HESSELBO, S.P. & JENKYN, H.C. 1995. A comparison of the Hettangian to Bajocian successions of Dorset and Yorkshire. In: TAYLOR, P.D. (ed.) *Field Geology of the British Jurassic*. Geological Society, London, 105–150.
- HESSELBO, S.P. & JENKYN, H.C. 1998. British Lower Jurassic sequence stratigraphy. In: DE GRACIANSKY, P.C., HARDENBOL, J., JACQUIN, T., FARLEY, M. & VAIL, P.R. (eds) *Mesozoic–Cenozoic Sequence Stratigraphy of European Basins*. Special Publication of the Society for Sedimentary Geology (SEPM), **60**, 561–581.
- HESSELBO, S.P., JENKYN, H.C. & OATES, M.J. 1998. The lower Lias Group of the Hebrides Basin. *Scottish Journal of Geology*, **34**, 23–60.
- HESSELBO, S.P., GRÖCKE, D., JENKYN, H.C., BJERRUM, C.J., FARRIMOND, P., MORGANS BELL, H.S. & GREEN, O. 2000a. Massive dissociation of gas hydrate during a Jurassic Oceanic Anoxic Event. *Nature*, **406**, 392–395.
- HESSELBO, S.P., MEISTER, C. & GRÖCKE, D. 2000b. A potential global stratotype for the Sinemurian–Pliensbachian boundary (Lower Jurassic), Robin Hood's Bay, UK: ammonite faunas and isotope stratigraphy. *Geological Magazine*, **137**, 601–607.
- HESSELBO, S.P., ROBINSON, S.A., SURLYK, F. & PIASECKI, S. 2002. Terrestrial and marine extinction at the Triassic–Jurassic boundary synchronized with major carbon-cycle perturbation: a link to initiation of massive volcanism?. *Geology*, **30**, 251–254.
- HOFFMAN, A., GRUSZCZYŃSKI, M., MALKOWSKI, K., HALAS, S., MATYJA, B.A. & WIERBOWSKI, A. 1991. Carbon and oxygen isotope curves for the Oxfordian of central Poland. *Acta Geologica Polonica*, **43**, 157–164.
- HOLLANDER, D.J., BESSEREAU, G., BELIN, S. & HUC, A.Y. 1991. Organic matter in the Early Toarcian shales, Paris Basin, France: a response to environmental changes. *Revue de l'Institut Français du Pétrole*, **46**, 543–562.
- HOLMES, M.E., SCHNEIDER, R.R., MÜLLER, P.J., SEGL, M. & WEFER, G. 1997. Reconstruction of past nutrient utilization in the eastern Angola Basin based on sedimentary $^{15}\text{N}/^{14}\text{N}$ ratios. *Paleoceanography*, **12**, 604–614.
- HORI, R.S. 1997. The Toarcian radiolarian event in bedded cherts from south-western Japan. *Marine Micropaleontology*, **30**, 159–169.
- HOWARTH, M.K. 1962. The Jet Rock Series and the Alum Shale Series of the Yorkshire Coast. *Proceedings of the Yorkshire Geological Society*, **33**, 381–422.
- HOWARTH, M.K. 1992. *The Ammonite Family Hildoceratidae in the Lower Jurassic of Britain. Part 1*. Monograph of the Palaeontographical Society, London.
- HOWARTH, R.J. & MCARTHUR, J.M. 1997. Statistics for strontium isotope stratigraphy: a robust LOWESS fit to the marine Sr-isotope curve for 0 to 206 Ma, with look-up table for derivation of numeric age. *Journal of Geology*, **105**, 441–456.
- HUC, A.Y., LALLIER-VERGES, E., BERTRAND, P., CARPENTIER, B. & HOLLANDER, D.J. 1992. Organic matter response to change of depositional environment in Kimmeridgian Shales. In: WHELAN, J.K. & FARRINGTON, J.W. (eds) *Organic Matter: Productivity, Accumulation, and Preservation in Recent and Ancient Sediments*. Columbia University Press, New York, 469–486.
- HUDSON, J.D. & ANDERSON, T.F. 1989. Ocean temperatures and isotopic compositions through time. *Transactions of the Royal Society of Edinburgh: Earth Sciences*, **80**, 183–192.
- HUDSON, J.D. & MARTIL, D.M. 1991. The Lower Oxford Clay: production and preservation of organic matter in the Callovian (Jurassic) of central England. In: TYSON, R.V. & PEARSON, T.H. (eds) *Modern and Ancient Continental Shelf Anoxia*. Geological Society, London, Special Publications, **58**, 363–397.
- HVOSLEF, S., DYPIK, H. & SOLLI, H. 1985. A combined sedimentological and organic geochemical study of the Jurassic/Cretaceous Janusfjellet Formation (Svalbard), Norway. *Organic Geochemistry*, **10**, 101–111.
- IVIMEY-COOK, H.C. 1971. Stratigraphical palaeontology of the Lower Jurassic of the Llanbedr (Mochras Farm) Borehole. In: WOODLAND, A.W. (ed.) *The Llanbedr (Mochras Farm) Borehole*. Report of the Institute of Geological Sciences, **71/18**, 87–92.
- IVIMEY-COOK, H.C. 1982. Biostratigraphy of the Lower Jurassic and Upper Triassic (Rhaetian) rocks of the Winterborne Kingston borehole, Dorset. In: RHYS, G.H., LOTT, G.K. & CALVER, M.A. (eds) *The Winterborne Kingston Borehole, Dorset, England*. Report of the Institute of Geological Sciences, **81/3**, 97–106.
- JEANDEL, C. 1993. Concentration and isotopic composition of Nd in the South Atlantic Ocean. *Earth and Planetary Science Letters*, **117**, 581–591.
- JENKYN, H.C. 1970a. Submarine volcanism and the Toarcian iron pisolites of western Sicily. *Eclogae Geologicae Helvetiae*, **63**, 741–774.
- JENKYN, H.C. 1970b. Fossil manganese nodules from the west Sicilian Jurassic. *Eclogae Geologicae Helvetiae*, **63**, 741–774.
- JENKYN, H.C. 1985. The early Toarcian and Cenomanian–Turonian anoxic events in Europe: comparisons and contrasts. *Geologische Rundschau*, **74**, 505–518.
- JENKYN, H.C. 1988. The early Toarcian (Jurassic) anoxic event: stratigraphic, sedimentary, and geochemical evidence. *American Journal of Science*, **288**, 101–151.
- JENKYN, H.C. 1996. Relative sea-level change and carbon isotopes: data from the Upper Jurassic (Oxfordian) of central and Southern Europe. *Terra Nova*, **8**, 75–85.
- JENKYN, H.C. 1997. Mesozoic anoxic events and palaeoclimate. *Zentralblatt für Geologie und Paläontologie*, **1999**, 943–949.
- JENKYN, H.C. & CLAYTON, C.J. 1986. Black shales and carbon isotopes in pelagic sediments from the Tethyan Lower Jurassic. *Sedimentology*, **33**, 87–106.
- JENKYN, H.C. & CLAYTON, C.J. 1997. Lower Jurassic epicontinental carbonates and mudstones from England and Wales: chemostratigraphic signals and the early Toarcian anoxic event. *Sedimentology*, **44**, 687–706.
- JENKYN, H.C. & SENIOR, J.R. 1991. Geological evidence for intra-Jurassic faulting in the Wessex Basin and its margins. *Journal of the Geological Society*,

- London, **148**, 245–260.
- JENKYN, H.C., GALE, A.S. & CORFIELD, R.M. 1994. Carbon- and oxygen-isotope stratigraphy of the English Chalk and Italian Scaglia and its palaeoclimatic significance. *Geological Magazine*, **131**, 1–34.
- JENKYN, H.C., GÉCZY, B. & MARSHALL, J.D. 1991. Jurassic manganese carbonates of central Europe and the early Toarcian anoxic event. *Journal of Geology*, **99**, 137–149.
- JENKYN, H.C., GRÖCKE, D. & HESSELBO, S.P. 2001. Nitrogen isotope evidence for water mass denitrification during the early Toarcian Oceanic Anoxic Event. *Paleoceanography*, **16**, 593–603.
- JENKYN, H.C., SARTI, M., MASETTI, D. & HOWARTH, M.K. 1985. Ammonites and stratigraphy of Lower Jurassic black shales and pelagic limestones from the Belluno Trough, Southern Alps, Italy. *Eclogae Geologicae Helvetiae*, **78**, 299–311.
- JIMÉNEZ, A.P., JIMÉNEZ DE CISNEROS, C., RIVAS, P. & VERA, J.A. 1996. The Early Toarcian anoxic event in the westernmost Tethys (Subbetic): paleogeographic and paleobiogeographic significance. *Journal of Geology*, **104**, 399–416.
- JONES, C.E. 1992. *Strontium isotopes in Jurassic and early Cretaceous seawater*. D.Phil. thesis, University of Oxford.
- JONES, C.E. & JENKYN, H.C. 2001. Seawater strontium isotopes, oceanic anoxic events, and seafloor hydrothermal activity in the Jurassic and Cretaceous. *American Journal of Science*, **301**, 112–149.
- JONES, C.E., HALLIDAY, A.N., REA, D.K. & OWEN, R.M. 1994a. Neodymium isotopic variations in North Pacific modern silicate sediment and the insignificance of detrital REE contributions to seawater. *Earth and Planetary Science Letters*, **127**, 55–66.
- JONES, C.E., JENKYN, H.C., COE, A.L. & HESSELBO, S.P. 1994b. Sr-isotopic variations in Jurassic and Cretaceous seawater. *Geochimica et Cosmochimica Acta*, **58**, 3061–3074.
- JONES, C.E., JENKYN, H.C. & HESSELBO, S.P. 1994c. Strontium isotopes in Early Jurassic seawater. *Geochimica et Cosmochimica Acta*, **58**, 1285–1301.
- KAMPSCHULTE, A., BRUCKSCHEN, P. & STRAUSS, H. 2001. The sulphur isotopic composition of trace sulphates in Carboniferous brachiopods: implications for coeval seawater, correlation with other geochemical cycles and isotope stratigraphy. *Chemical Geology*, **175**, 149–173.
- KATZ, A. 1973. The interaction of magnesium with calcite during crystal growth at one atmosphere. *Geochimica et Cosmochimica Acta*, **37**, 1563–1587.
- KENIG, F., HAYES, J.M., POPP, B.N. & SUMMONS, R.E. 1994. Isotopic biogeochemistry of the Oxford Clay Formation (Jurassic), UK. *Journal of the Geological Society, London*, **151**, 139–152.
- KENNEDY, M.J., PEVEAR, D.R. & HILL, R.J. 2001. Mineral surface control of organic carbon in black shale. *Science*, **295**, 657–660.
- KOCH, P.L., ZACHOS, J.C. & GINGERICH, P.D. 1992. Correlation between isotope records in marine and continental carbon reservoirs near the Palaeocene/Eocene boundary. *Nature*, **358**, 319–322.
- KOENIG, R.B., DENISON, R.E., BURKE, W.H., HETHERINGTON, E.A. & DAHL, D.A. 1990. Construction of the Triassic and Jurassic portion of the Phanerozoic curve of seawater $^{87}\text{Sr}/^{86}\text{Sr}$. *Chemical Geology*, **80**, 327–349.
- KÜSPERT, W. 1982. Environmental changes during oil shale deposition as deduced from stable isotope ratios. In: EINSELE, G. & SEILACHER, A. (eds) *Cyclic and Event Stratification*. Springer, Berlin, 482–501.
- KÜSPERT, W. 1983. *Faziestypen des Posidonienschiefer. Eine isotopengeologische, organisch-chemische und petrographische Studie*. Thesis, University of Tübingen.
- LANG, W.D., SPATH, L.F., COX, R.L. & MUIR WOOD, H.M. 1928. The Belemnite Marls of Charmouth, a series in the Lias of the Dorset Coast. *Quarterly Journal of the Geological Society, London*, **84**, 179–257.
- LEA, D.W., MASHIOTTA, T.A. & SPERO, H.J. 1999. Controls on magnesium and strontium uptake in planktonic foraminifera determined by live culturing. *Geochimica et Cosmochimica Acta*, **63**, 2369–2379.
- LEAR, C.H., ELDERFIELD, H. & WILSON, P.A. 2000. Cenozoic deep-sea temperatures and global ice volumes from Mg/Ca in benthic foraminiferal calcite. *Science*, **287**, 269–272.
- LEITH, T.L., WEISS, H.M., MØRK, A. & 10 OTHERS 1992. Mesozoic hydrocarbon source-rocks of the Arctic region. In: VORREN, T.O., BERGSAGER, E., DAHL-STAMMES, Ø.A., HOLTER, E., JOHANSEN, B., LIE, E. & LUND, T.B. (eds) *Arctic Geology and Petroleum Potential. Proceedings of the Norwegian Petroleum Society Conference, August 1990, Tromsø, Norway*. Norwegian Petroleum Society Special Publication, **2**, 1–25.
- MCCARTHER, J.M. 1994. Recent trends in strontium isotope stratigraphy. *Terra Nova*, **6**, 331–358.
- MCCARTHER, J.M., DONOVAN, D.T., THIRLWALL, M.F., FOUKE, B.W. & MATTEY, D. 2000a. Strontium isotope profile of the early Toarcian (Jurassic) oceanic anoxic event, the duration of ammonite biozones, and belemnite palaeotemperatures. *Earth and Planetary Science Letters*, **179**, 269–285.
- MCCARTHER, J.M., MORTON, N. & THIRLWALL, M.F. 2000b. Strontium isotope stratigraphy of the Aalenian/Bajocian auxiliary stratotype point at Bearerraig, Isle of Skye, NW Scotland. In: HALL, R.L. & SMITH, P.L. (eds) *Advances in Jurassic Research 2000. Proceedings of the Fifth International Symposium on the Jurassic System, Vancouver, Canada*. GeoResearch Forum, **6**, 137–144.
- MCCARTHER, J.M., HOWARTH, R.J. & BAILEY, T.R. 2001. Strontium isotope stratigraphy: LOWESS Version 3: best fit to the marine Sr-isotope curve for 0–509 Ma and accompanying look-up table for deriving numerical age. *Journal of Geology*, **109**, 155–170.
- MCELWAIN, J.C., BEERLING, D.J. & WOODWARD, F.I. 1999. Fossil plants and global warming at the Triassic–Jurassic boundary. *Science*, **285**, 1386–1390.
- MCCROBERTS, C.A., FURRER, H. & JONES, D.S. 1997. Palaeoenvironmental interpretation of a Triassic–Jurassic boundary section from western Austria based on palaeoecological and geochemical data. *Palaeogeography, Palaeoclimatology, Palaeoecology*, **136**, 79–95.
- MAGOON, L.B. & CLAYPOOL, G.E. 1984. The Kingak Shale of northern Alaska—regional variations in organic geochemical properties and petroleum source rock quality. *Organic Geochemistry*, **6**, 533–542.
- MARSHALL, J.D. 1992. Climatic and oceanographic signals from the carbonate rock record and their preservation. *Geological Magazine*, **129**, 143–160.
- MARTIN, E.E. & HALEY, B.A. 2000. Fossil fish teeth as proxies for seawater Sr and Nd isotopes. *Geochimica et Cosmochimica Acta*, **64**, 835–847.
- MATYJA, B.A. & WIERBOWSKI, A. 1994. On correlation of Submediterranean and Boreal ammonite zonations of the middle and Upper Oxfordian: new data from central Poland. In: CARIQU, E. & HANTZPERGUE, P. (eds) *3ème Symposium International de Stratigraphie du Jurassique. Mémoire Special Geobios*, **17**, 351–358.
- MONACO, P., NOCCHI, M., ORTEGA-HUERTAS, M., PALOMO, I., MARTINEZ, F. & CHIAVINI, G. 1994. Depositional trends in the Valdorbia Section (Central Italy) during the Early Jurassic, as revealed by micropaleontology, sedimentology and geochemistry. *Eclogae Geologicae Helvetiae*, **87**, 157–223.
- MORANTE, R. & HALLAM, A. 1996. Organic carbon isotopic record across the Triassic–Jurassic boundary in Austria and its bearing on the cause of the mass extinction. *Geology*, **24**, 391–394.
- MORETTINI, E. 1998. *Lower Jurassic stable isotope stratigraphy (carbon, oxygen, nitrogen) of the Mediterranean Tethys (Central Italy and southern Spain)*. Thesis, University of Lausanne.
- MORETTINI, E. & BARTOLINI, A. 1999. Stable carbon isotope stratigraphy in the Umbria–Marche and Sabina realm. In: COLACICCHI, R., PARISI, G. & ZAMPARELLI, V. (eds) *Bioevents and Integrate Stratigraphy of the Triassic and Jurassic in Italy*. Special Publication Palaeopelagos, **3**, 131–135.
- MORGANS-BELL, H.S., COE, A., HESSELBO, S.P., JENKYN, H.C., WEEDON, G.P., MARSHALL, J.E.A. & WILLIAMS, C.J. 2001. The stratotype of the Kimmeridge Clay Formation (Upper Jurassic) based on exposures and boreholes in south Dorset, UK. *Geological Magazine*, **138**, 511–539.
- MORRIS, K.A. 1980. Comparison of major sequences of organic-rich mud deposition in the British Jurassic. *Journal of the Geological Society, London*, **137**, 157–170.
- MORTON, N. & HUDSON, J.D. 1995. Field guide to the Jurassic of the Isles of Raasay and Skye, Inner Hebrides, NW Scotland. In: TAYLOR, P.D. (ed.) *Field Geology of the British Jurassic*. Geological Society, London, 209–280.
- MUCCI, A. 1987. The influence of temperature on the composition of magnesium calcite overgrowths precipitated from seawater. *Geochimica et Cosmochimica Acta*, **57**, 1977–1984.
- MURPHY, N.J., SAUER, M.J. & ARMSTRONG, J.P. 1995. Toarcian source rock potential in the North Celtic Sea Basin, offshore Ireland. In: CROKER, P.F. & SHANNON, P.M. (eds) *The Petroleum Geology of Ireland's Offshore Basins*. Geological Society, London, Special Publications, **93**, 193–207.
- NAYDIN, D.P. & TEYS, R.V. 1976. Oxygen isotope compositions of Eurasian Toarcian–Aalenian seas. *Geochemistry International*, **13**, 163–173.
- NIKITENKO, B.L. & SHURYGIN, B.N. 1992. Lower Toarcian black shales and Pliensbachian–Toarcian crisis of the biota of Siberian paleoseas. In: THURSTON, D.K. & FUJITA, K. (eds) *Proceedings, International Conference on Arctic Margins*. US Department of the Interior, Anchorage, AK, 39–44.
- NINI, C., NOCCHI, M. & VENTURI, F. 1996. The Toarcian marly–calcareous succession in the M. Martani area (Northern Apennines): lithostratigraphy, biostratigraphy, paleoecology and effects of Tethysian events on the depositional environment. *Bollettino della Società Paleontologica Italiana*, **35**, 281–319.
- OHKOUCHI, N., KAWAMURA, K., KAJIWARA, Y., WADA, E., OKADA, M., KANAMATSU, T. & TAIRA, A. 1999. Sulfur isotope records around Livello Bonarelli (northern Apennines, Italy) black shale at the Cenomanian–Turonian boundary. *Geology*, **27**, 535–538.
- O'SULLIVAN, K.N.O., IVIMEY-COOK, H.C., LEWIS, B.J. & HARRISON, R.K. 1971. Log of the Llanbedr (Mochras Farm) Borehole. In: WOODLAND, A.W. (ed.) *The Llanbedr (Mochras Farm) Borehole*. Report of the Institute of Geological Sciences, **71/18**, 11–35.
- PADDEN, M. 2001. *Late Jurassic paleoceanography: evidence from stable isotopes and carbonate sedimentology*. Thesis, University of Zürich.
- PADDEN, M., WEISSERT, H. & DE RAFELIS, M. 2001. Evidence for Late Jurassic methane hydrate release: opening of a Pangean gateway. *Geology*, **29**,

- 223–226.
- PAGE, K.N. 1992. The sequence of ammonite correlated horizons in the British Sinemurian. *Newsletters on Stratigraphy*, **27**, 129–156.
- PAGE, K.N. 1995. East Quantoxhead, Somerset, England; a potential global stratotype section and point (GSSP) for the base of the Sinemurian Stage (Lower Jurassic). *Proceedings of the Ussher Society*, **8**, 446–450.
- PÁLFY, J. & SMITH, P.L. 2000. Synchrony between Early Jurassic extinction, oceanic anoxic event, and the Karoo–Ferrar flood basalt volcanism. *Geology*, **28**, 747–750.
- PÁLFY, J., DEMÉNY, A., HASS, J., HETÉNYI, M., ORCHARD, M.J. & VETŐ, I. 2001. Carbon isotope anomaly and other geochemical changes at the Triassic–Jurassic boundary from a marine section in Hungary. *Geology*, **29**, 1047–1050.
- PALMER, C.P. 1972. The Lower Lias (Lower Jurassic) between Watchet and Llistock in North Somerset (United Kingdom). *Newsletters on Stratigraphy*, **2**, 1–30.
- PALMER, M.R. & EDMOND, J.M. 1989. The strontium isotope budget of the modern ocean. *Earth and Planetary Science Letters*, **92**, 11–26.
- PALMER, M.R. & ELDERFIELD, H. 1985. Sr isotope composition of sea water over the past 75 Myr. *Nature*, **314**, 526–528.
- PARISI, G., BALDANZA, A., BENEDETTI, L., MATTIOLI, E., VENTURI, F. & CRESTA, S. 1998. Toarcian stratigraphy of the Colle d'Orlando section (Umbria, Central Italy, northern Apennine). *Bollettino della Società Paleontologica Italiana*, **37**, 3–39.
- PARISI, G., ORTEGA-HUERTAS, M., NOCCHI, M., PALOMO, I., MONACO, P. & MARTINEZ, F. 1996. Stratigraphy and geochemical anomalies of the early Toarcian oxygen-poor interval in the Umbria–Marche Apennines (Italy). *Geobios*, **29**, 469–484.
- PARKINSON, D.N. 1994. *The sequence stratigraphy of the Lower Jurassic of Western Europe*. D.Phil. thesis, University of Oxford.
- PAYTAN, A., KASTNER, M., CAMPBELL, D. & THIEMENS, M.H. 1998. Sulfur isotopic composition of Cenozoic seawater sulfate. *Science*, **282**, 1459–1462.
- PEDERSEN, T.F. & CALVERT, S.E. 1990. Anoxia vs. productivity: what controls the formation of organic-carbon-rich sediments and sedimentary rocks?. *AAPG Bulletin*, **74**, 454–466.
- PEGRAM, W.J., KRISHNASWAMI, S., RAVIZZA, G.E. & TUREKIAN, K.K. 1992. The record of seawater $^{187}\text{Os}/^{186}\text{Os}$ variation through the Cenozoic. *Earth and Planetary Science Letters*, **113**, 569–576.
- PETTINELLI, R., NOCCHI, M. & PARISI, G. 1995. Late Pliensbachian–Toarcian biostratigraphy and environmental interpretations in the Ionian Basin (Lefkas Island, western Greece) as compared to the Umbria–Marchean Basin (Central Italy). *Bollettino del Servizio Geologico d'Italia*, **114**, 97–158.
- PEUCKER-EHRENBRINK, B. & RAVIZZA, G. 2000. The marine osmium isotope record. *Terra Nova*, **12**, 205–219.
- PEUCKER-EHRENBRINK, B., RAVIZZA, G. & HOFFMAN, A.W. 1995. The marine $^{187}\text{Os}/^{186}\text{Os}$ record of the past 80 million years. *Earth and Planetary Science Letters*, **130**, 155–167.
- PIEPGRAS, D.J. & JACOBSEN, S.B. 1988. The isotopic composition of neodymium in the North Pacific. *Geochimica et Cosmochimica Acta*, **52**, 1373–1381.
- PIEPGRAS, D.J. & WASSERBURG, G.J. 1980. Neodymium isotopic variations in seawater. *Earth and Planetary Science Letters*, **50**, 128–138.
- PIEPGRAS, D.J. & WASSERBURG, G.J. 1987. Rare earth element transport in the western North Atlantic inferred from Nd isotopic observations. *Geochimica et Cosmochimica Acta*, **51**, 1257–1271.
- PIEPGRAS, D.J., WASSERBURG, G.J. & DASCH, E.J. 1979. The isotopic composition of Nd in different ocean masses. *Earth and Planetary Science Letters*, **45**, 223–236.
- PISERA, A., SATIR, M., GRUSZCZYŃSKI, M., HOFFMAN, A. & MALKOWSKI, K. 1992. Variation in $\delta^{13}\text{C}$ and $\delta^{18}\text{O}$ in Late Jurassic carbonates, submediterranean province, Europe. *Annales Societatis Geologorum Poloniae*, **62**, 141–147.
- PODLAHA, O.G., MUTTERLOSE, J. & VEIZER, J. 1998. Preservation of $\delta^{18}\text{O}$ and $\delta^{13}\text{C}$ in belemnite rostra from the Jurassic/early Cretaceous successions. *American Journal of Science*, **298**, 324–347.
- POLGÁRI, I.M., OKITA, P.M. & HEIN, J.R. 1991. Stable isotope evidence for the origin of the Úrkút manganese ore deposit, Hungary. *Journal of Sedimentary Petrology*, **61**, 384–393.
- PRESCOTT, D.M. 1988. The geochemistry and palaeoenvironmental significance of iron pisoliths and ferromanganese crusts from the Jurassic of Mallorca. *Eclogae Geologicae Helveticae*, **81**, 387–414.
- PRICE, G.D. & SELLWOOD, B.W. 1994. Palaeotemperatures indicated by Upper Jurassic (Kimmeridgian–Tithonian) fossils from Mallorca determined by oxygen isotopic composition. *Palaeogeography, Palaeoclimatology, Palaeoecology*, **110**, 1–10.
- PRIDE, C., THUNELL, R., SIGMAN, D., KEIGWIN, L. & ALTABET, M. 1999. Nitrogen isotopic variations in the Gulf of California since the last deglaciation: response to global climate change. *Paleoceanography*, **14**, 397–409.
- RAISWELL, R. 1988. Chemical model for the origin of minor limestone–shale cycles by anaerobic methane oxidation. *Geology*, **16**, 641–644.
- RAMANAMPISOA, L. & DISNAR, J.R. 1994. Primary control of paleoproducton on organic matter preservation and accumulation in the Kimmeridge rocks of Yorkshire. *Organic Geochemistry*, **21**, 1153–1167.
- RAVIZZA, G. 1993. Variations in the $^{187}\text{Os}/^{186}\text{Os}$ ratio of seawater over the past 28 million years as inferred from metalliferous carbonates. *Earth and Planetary Science Letters*, **118**, 335–348.
- RAVIZZA, G. & TUREKIAN, K.T. 1989. Application of the ^{187}Re – ^{187}Os system to black shale geochronometry. *Geochimica et Cosmochimica Acta*, **53**, 3257–3262.
- REES, C.E., JENKINS, W.J. & MONSTER, J. 1978. The sulphur isotope composition of ocean water sulphate. *Geochimica et Cosmochimica Acta*, **42**, 377–381.
- RENARD, M. 1986. Pelagic carbonate chemostratigraphy (Sr, Mg, ^{18}O , ^{13}C). *Marine Micropaleontology*, **10**, 117–164.
- RIBOULLEAU, A., BAUDIN, F., DAUX, V., HANTZPERGUE, P., RENARD, M. & ZAKHAROV, V. 1998. Évolution de la paléotempérature des eaux de la plate-forme russe au cours du jurassique supérieur. *Comptes Rendus de l'Académie des Sciences, Paris, Sciences de la Terre et des Planètes*, **326**, 239–246.
- RIEGRAF, W., WERNER, G. & LÖRCHER, F. 1984. *Der Posidonienschiefer. Biostratigraphie, Fauna und Fazies des südwestdeutschen Untertoarciums (Lias c)*. F. Enke, Stuttgart.
- ROBERTSON, A.H.F. & OGG, J.G. 1986. Palaeoceanographic setting of the Callovian North Atlantic. In: SUMMERHAYES, C.P. & SHACKLETON, N.J. (eds) *North Atlantic Palaeoceanography*. Geological Society, London, Special Publications, **21**, 283–298.
- RÖHL, J., SCHMID-RÖHL, A., OSCHMANN, W., FRIMMEL, A. & SCHWARK, L. 2001. The Posidonia Shale (Lower Toarcian) of SW-Germany: an oxygen-depleted ecosystem controlled by sea level and palaeoclimate. *Palaeogeography, Palaeoclimatology, Palaeoecology*, **165**, 27–52.
- ROMANEK, C.S., GROSSMAN, E.L. & MORSE, J.W. 1992. Carbon isotopic fractionation in synthetic aragonite and calcite: effects of temperature and precipitation rate. *Geochimica et Cosmochimica Acta*, **56**, 419–430.
- ROSALLES, I., QUESADA, S. & ROBLES, S. 2001. Primary and diagenetic isotopic signals in fossils and hemipelagic carbonates: the Lower Jurassic of northern Spain. *Sedimentology*, **48**, 1149–1169.
- SÆLEN, G., DOYLE, P. & TALBOT, M.R. 1996. Stable-isotope analyses of belemnite rostra from the Whitby Mudstone Fm, England: surface water conditions during deposition of a marine black shale. *Palaios*, **11**, 97–117.
- SÆLEN, G., TYSON, R.V., TALBOT, M.R. & TELNÆS, N. 1998. Evidence of recycling of isotopically light CO_2 (aq) in stratified black shale basins: contrasts between the Whitby Mudstone and Kimmeridge Clay formations, United Kingdom. *Geology*, **26**, 747–750.
- SÆLEN, G., TYSON, R.V., TELNÆS, N. & TALBOT, M.R. 2000. Contrasting watermass conditions during deposition of the Whitby Mudstone (Lower Jurassic) and Kimmeridge Clay (Upper Jurassic) formations, UK. *Palaeogeography, Palaeoclimatology, Palaeoecology*, **163**, 163–196.
- SAHAGIAN, D., PINOUS, O., OLFERIEV, A. & ZAKHAROV, V. 1996. Eustatic curve for the Middle Jurassic–Cretaceous based on Russian Platform and Siberian stratigraphy: zonal resolution. *AAPG Bulletin*, **80**, 1433–1458.
- SANDBERG, P.A. 1985. Nonskeletal aragonite and pCO_2 in the Phanerozoic and Proterozoic. In: SUNDQUIST, E.T. & BROECKER, W.S. (eds) *The Carbon Cycle and Atmospheric CO_2* . Monograph of the American Geophysical Union, **32**, 565–594.
- SCHLANGER, S.O. 1988. Strontium storage and release during deposition and diagenesis of marine carbonates related to sea-level variations. In: LERMAN, A. & MEYBECK, M. (eds) *Physical and Chemical Weathering in Geochemical Cycles*. NATO ASI Series, **251**, 75–119.
- SCHMID-RÖHL, A., RÖHL, J., OSCHMANN, W. & FRIMMEL, A. 1999. Der Posidonienschiefer (Lias c) Südwestdeutschlands: hochauflösende geochemische, palökologische und sedimentologische Untersuchungen. *Zentralblatt für Geologie und Paläontologie*, **1997**, 989–1004.
- SCHOLLE, P.A. & ARTHUR, M.A. 1980. Carbon isotope fluctuations in Cretaceous pelagic limestones: potential stratigraphic and petroleum exploration tool. *AAPG Bulletin*, **64**, 67–87.
- SCHOOUTEN, S., VAN KAAM PETERS, H., RIJPSMA, W.I.C., SCHOELL, M. & SINNINGHE DAMSTÉ, J. 2000. Effects of an oceanic anoxic event on the stable carbon isotopic composition of Early Toarcian carbon. *American Journal of Science*, **300**, 1–22.
- SELLWOOD, B.W. 1972. Regional environmental changes across a Lower Jurassic stage boundary in Britain. *Palaeontology*, **15**, 124–157.
- SHAW, H.F. & WASSERBURG, G.J. 1985. Sm–Nd in marine carbonates and phosphates: implications for Nd isotopes in seawater and crustal ages. *Geochimica et Cosmochimica Acta*, **49**, 503–518.
- SINNINGHE DAMSTÉ, J.S., KOK, M.D., KÖSTER, J. & SCHOOUTEN, S. 1998. Sulfurized carbohydrates: an important sink for organic carbon?. *Earth and Planetary Science Letters*, **164**, 7–13.
- SOUSSI, M., BEN ISMAIL, M.H. & M'RABET, A. 1990. Les 'black shales' toarciens de Tunisie centrale: témoins d'événement anoxique sur la marge sud téthysienne. *Comptes Rendus de l'Académie des Sciences, Paris, Série II*, **310**, 591–596.

- SPAETH, CH.R., HOEFS, J. & VETTER, U. 1971. Some aspects of isotopic composition of belemnites and related paleotemperatures. *Geological Society of America Bulletin*, **82**, 3139–3150.
- SPERO, H.J., BIJMAT, J., LEA, D.W. & BEMIS, B.E. 1997. Effect of seawater carbonate concentration on foraminiferal carbon and oxygen isotopes. *Nature*, **390**, 497–500.
- STEIN, R., RULLKÖTTER, J. & WELTE, D.H. 1986. Accumulation of organic-rich sediments in the Late Jurassic and early Cretaceous Atlantic Ocean—a synthesis. *Chemical Geology*, **56**, 1–32.
- STEVENS, G.R. & CLAYTON, R.N. 1971. Oxygen isotope studies on Jurassic and Cretaceous belemnites from New Zealand and their biogeographic significance. *New Zealand Journal of Geology and Geophysics*, **14**, 829–897.
- STILLE, P. & FISCHER, H. 1990. Secular variation in the isotopic composition of Nd in Tethys seawater. *Geochimica et Cosmochimica Acta*, **54**, 3139–3145.
- STILLE, P., CLAUER, N. & ABRECHT, J. 1989. Nd isotopic composition of Jurassic Tethys seawater and the genesis of Alpine Mn-deposits: evidence from Sr–Nd isotope data. *Geochimica et Cosmochimica Acta*, **53**, 1095–1099.
- STILLE, P., STEINMANN, M. & RIGGS, S.R. 1996. Nd isotope evidence for the evolution of the paleocurrents in the Atlantic and Tethys Oceans during the past 180 Ma. *Earth and Planetary Science Letters*, **144**, 9–19.
- STOLL, H.M. & SCHRAG, D.P. 1996. Evidence for glacial control of rapid sea level changes in the Early Cretaceous. *Science*, **272**, 1771–1774.
- STOLL, H.M. & SCHRAG, D.P. 1998. Effects of Quaternary sea level changes on strontium in seawater. *Geochimica et Cosmochimica Acta*, **62**, 1107–1118.
- STOLL, H.M. & SCHRAG, D.P. 2000. Coccolith Sr/Ca as a new indicator of coccolithophorid calcification and growth rate. *Geochemistry Geophysics Geosystems*, **1**, paper number 1999GC000015.
- STOLL, H.M. & SCHRAG, D.P. 2001. Sr/Ca variations in Cretaceous carbonates: relation to productivity and sea level changes. *Palaeogeography, Palaeoclimatology, Palaeoecology*, **168**, 311–336.
- STONELEY, R. 1987. A review of petroleum source rocks in parts of the middle East. In: BROOKS, J. & FLEET, A.J. (eds) *Marine Petroleum Source Rocks*. Geological Society, London, Special Publications, **26**, 263–269.
- STRAUSS, H. 1999. Geological evolution from isotope proxy signals—sulfur. *Chemical Geology*, **161**, 89–101.
- SURLYK, F. 1987. Slope and deep gully sandstones, Upper Jurassic, East Greenland. *AAPG Bulletin*, **71**, 464–475.
- TOYODA, K. & TOKONAMI, M. 1990. Diffusion of rare-earth elements in fish teeth from deep-sea sediments. *Nature*, **345**, 607–609.
- TRIBOVIALLARD, N.-P. 1988. Géochimie organique et minérale dans les Terres Noires calloviennes et oxfordiennes du bassin dauphinois (France SE): mise en évidence de cycles climatiques. *Bulletin de la Société Géologique de France, Série 8*, **4**, 141–150.
- TRIBOVIALLARD, N.-P., DESPRAIRES, A., LALLIER-VERGES, E., BERTRAND, P., MOUREAU, N., RAMDANI, A. & RAMANAMPISOA, L. 1994. Geochemical study of organic-matter rich cycles from the Kimmeridge Clay formation of Yorkshire (UK): productivity versus anoxia. *Palaeogeography, Palaeoclimatology, Palaeoecology*, **108**, 165–181.
- URLICH, M. 1977. The Lower Jurassic in southwestern Germany. *Stuttgarter Beiträge zur Naturkunde, Series B (Geologie und Paläontologie)*, **24**, 1–41.
- VAKHRA MEYEV, V.A. 1982. *Classopolis* pollen as an indicator of Jurassic and Cretaceous climate. *International Geological Review*, **24**, 1190–1196.
- VAN KAAM-PETERS, H.M.E. 1997. The depositional environment of Jurassic organic-rich sedimentary rocks in NW Europe. A biomarker approach. *Geologica Ultraiectiona, Mededelingen van de Faculteit Aardwetenschappen Universiteit Utrecht*, 153.
- VAN KAAM-PETERS, H.M.E., SCHOUTEN, S., KÖSTER, J. & SINNINGHE DAMSTÉ, J.S. 1998. Controls on the molecular and carbon isotopic composition of organic matter deposited in a Kimmeridgian euxinic shelf sea: evidence for preservation of carbohydrates through sulfurisation. *Geochimica et Cosmochimica Acta*, **62**, 3259–3283.
- VEIZER, J. 1974. Chemical diagenesis of belemnite shells and possible consequences for paleotemperature determinations. *Neues Jahrbuch für Geologie und Paläontologie, Abhandlungen*, **147**, 91–111.
- VEIZER, J. & FRITZ, P. 1976. Possible control of post-depositional alteration in oxygen paleotemperature determinations. *Earth and Planetary Science Letters*, **33**, 255–260.
- VEIZER, J., ALA, D., AZMY, K. & 12 OTHERS 1999. $^{87}\text{Sr}/^{86}\text{Sr}$, $\delta^{13}\text{C}$ and $\delta^{18}\text{O}$ evolution of Phanerozoic seawater. *Chemical Geology*, **161**, 59–88.
- VEIZER, J., BUHL, D., DIENER, A. & 8 OTHERS 1997. Strontium isotope stratigraphy: potential resolution and event correlation. *Palaeogeography, Palaeoclimatology, Palaeoecology*, **132**, 65–77.
- VETŐ, I., DEMÉNY, A., HERTELENDI, E. & HETÉNYI, M. 1997. Estimation of primary productivity in the Toarcian Tethys—a novel approach based on TOC, reduced sulphur and manganese contents. *Palaeogeography, Palaeoclimatology, Palaeoecology*, **132**, 355–371.
- WARD, P.D., HAGGART, J.W., CARTER, E.S., WILBUR, D., TIPPER, H.W. & EVANS, T. 2001. Sudden productivity collapse associated with the Triassic–Jurassic boundary mass extinction. *Science*, **292**, 1148–1151.
- WEEDON, G.P. & JENKYN, H.C. 1990. Regular and irregular climatic cycles and the Belemnite Marls (Pliensbachian, Lower Jurassic, Wessex Basin). *Journal of the Geological Society, London*, **147**, 915–918.
- WEEDON, G.P. & JENKYN, H.C. 1999. Cyclostratigraphy and the Early Jurassic timescale: data from the Belemnite Marls, Dorset, Southern England. *Geological Society of America Bulletin*, **111**, 1823–1840.
- WEISSERT, H. & CHANNELL, J.E.T. 1989. Tethyan carbon isotope stratigraphy across the Jurassic–Cretaceous boundary: an indicator of decelerated carbon cycling. *Paleoceanography*, **4**, 483–494.
- WEISSERT, H. & MOHR, H. 1996. Late Jurassic climate and its impact on carbon cycling. *Palaeogeography, Palaeoclimatology, Palaeoecology*, **122**, 27–43.
- WIERZBOWSKI, H. 2002. Detailed oxygen and carbon isotope stratigraphy of the Oxfordian in Central Poland. *International Journal of Earth Sciences (Geologische Rundschau)*, **91**, 304–314.
- WILKINSON, B.H. & ALGEO, T.J. 1989. Sedimentary carbonate record of calcium–magnesium cycling. *American Journal of Science*, **289**, 1158–1194.
- WILLIAMS, C.J., HESSELBO, S.P., JENKYN, H.C. & MORGANS-BELL, H.S. 2001. Quartz silt in mudrocks as a key to sequence stratigraphy (Kimmeridge Clay Formation, Late Jurassic, Wessex Basin, UK). *Terra Nova*, **13**, 449–455.
- WOODFINE, R., JENKYN, H.C., SARTI, M., BRUNI, R. & BARONCINI, F. 2001. Stable-isotope analysis of Italian shallow-water carbonates: the response of Mesozoic platform carbonates to Oceanic Anoxic Events. *EOS Transactions, American Geophysical Union, Fall Meeting Supplement*, **82**, Abstract PP32A-01512.
- YAPP, C.Y. & POTH, H. 1996. Carbon isotopes in continental weathering environments and variations in ancient atmospheric CO_2 . *Earth and Planetary Science Letters*, **137**, 71–82.
- YASAMANOV, N.A. 1981. Paleothermometry of Jurassic, Cretaceous, and Paleogene periods of some regions of the USSR. *International Geology Review*, **23**, 700–706.
- ZACHOS, J.C., STOTT, L.D. & LOHMANN, K.C. 1994. Evolution of early Cenozoic marine temperatures. *Paleoceanography*, **9**, 353–387.
- ZEMPOLICH, W.G. & ERBA, E. 1999. Sedimentologic and chemostratigraphic recognition of third-order sequences in resedimented carbonate: the Middle Jurassic Vajont Limestone. In: HARRIS, P.M., SALLER, A.H. & SIMO, J.A. (eds) *Advances in Carbonate Sequence Stratigraphy: Application to Reservoirs, Outcrops and Models*. SEPM (Society for Sedimentary Geology) Special Publication, **63**, 335–370.

Received 18 October 2001; revised typescript accepted 25 February 2002.

Scientific editing by Anthony Cohen.